

Adopted Plan

July 2015

West London Waste Plan

A Joint Waste Plan for the London Boroughs of Brent, Ealing, Harrow, Hillingdon, Hounslow, Richmond upon Thames and Old Oak and Park Royal Development Corporation

Adopted Plan

July 2015

This is the adopted version of the Plan.

Executive Summary

- 1. For some time, both the European and UK Governments have been concerned that we are sending too much of our waste for disposal not enough is being recycled and re-used.
- 2. Consequently, every local authority must produce a plan detailing how it will deal with waste generated in its area over the next 15 years. These plans make up a part of the authority's Local Plan and show which factors they will take into account when deciding on whether to grant planning permissions for new waste management facilities or extensions and substantive changes to existing ones.
- 3. In West London, six London boroughs agreed to co-operate to produce a single waste plan for their combined area that now forms part of each of their respective Local Plans. It also forms part of the development plan for the Old Oak and Park Royal Development Corporation (OPDC).
- 4. Preparation of the West London Waste Plan involved a number of stages and these have included evidence gathering, technical assessment and public consultation. This adopted Plan includes modifications made to the Proposed Submission Plan that underwent independent examination between July 2014 and March 2015 and was found sound by an independent Planning Inspector in March 2015.
- 5. In London, the Mayor set out in the London Plan (adopted in 2011) projections of how much municipal waste and commercial and industrial waste is likely to be generated in the capital over the next 20 years. Each borough was allocated an amount of London's waste that it is required to positively plan for and manage. This includes ensuring that sufficient capacity is identified to meet the apportioned targets in the London Plan (2011). By each borough meeting its apportionment, London will dramatically reduce its reliance on landfill and move towards being net self-sufficient overall.
- 6. The West London Waste Plan:
 - details the estimated amounts for the different types of waste that will be produced in West London up to 2031;
 - identifies and protects the current sites to help deal with that waste;

¹ 'Net self- sufficient' means that the <u>equivalent</u> of 100 per cent of London's waste will be managed within London

i

- identifies the shortfall of capacity needed over the life of the Plan (to 2031); and
- allocates a set of sites to meet the shortfall which are preferred for waste related development.
- 7. This Plan has been prepared with the objective of ensuring consistency with national Government policy and general conformity with the London Plan (2011).
- 8. All policies of this Plan will be taken into account when decisions are made on planning applications for waste development along with any relevant policies in each borough's development plan.
- 9. The Plan comprises seven sections, covering:
 - i. An introduction to the West London Waste Plan;
 - ii. The Vision and Objectives of the Plan;
 - iii. How waste is managed at present;
 - iv. An explanation of what will be needed in the future to manage waste;
 - v. Details of the sites identified for future waste facilities;
 - vi. Policies to guide the determination of planning applications for new waste facilities; and
 - vii. An explanation of how implementation of the Plan is being monitored.
- 10. The existing sites and additional sites allocated in the Plan are set out in the tables below:

Table i: Existing waste sites allocated in the Plan

Site Number	Name	Site Area (ha)	Borough
352	Twyford Waste Transfer Station	Transfer Station 1.24 Brent (OPDC)*	
1261	Veolia Transfer Station, Marsh Road	2.71	Brent
309*	Greenford Reuse & Recycling Site	1.78 Ealing	
310*	Greenford Depot, Greenford Road		9

Site Number	Name	Site Area (ha)	Borough
328#	8# Quattro, Victoria Road, Park Royal 0.7		Ealing (OPDC)**
222	Council Depot, Forward Drive	2.31	Harrow
331	Rigby Lane Waste Transfer Station	0.91	Hillingdon
342	Twickenham Depot	2.67	Richmond
Total		12.32	

^{*}These two sites are contiguous and part of a larger site: for the purposes of the Plan, they are considered as a single, consolidated site

This site is subject to a High Speed 2 (HS2) Safeguarding Direction and will not be available from 2017 until 2024

Table ii: Additional sites allocated in the Plan for waste management uses

Site Number	Name	Site Area (ha)	Borough
2861	Western International Market	3.20	Hounslow
Total		3.20	

Combined Total Area = 15.52 hectares

^{**}Falls within the Old Oak and Park Royal Development Corporation area

Contents

Exec	cutive Summary	<i>i</i>
Con	tents	<i>iv</i>
Figu	res & Tables	<i>vi</i>
Мар	s of Allocated Sites	vii
1	The West London Waste Plan	1
1.1	Preparation of the Plan	1
1.2	Why Is The West London Waste Plan Needed?	2
1.3	Relationship with Other Planning Strategies and the Plan's Status	4
1.4	Sustainability Appraisal and Other Assessments	8
1.5	Community and Stakeholder Consultation	8
1.6	Proposed Submission WLWP	9
1.7	Planning applications for waste management facilities	. 10
1.8	West London Waste Authority	. 11
2	Vision and Objectives of the Plan	12
2.1	Vision	. 12
2.2	Strategic Objectives	. 12
3	Existing Waste Management	13
3.1	Existing Waste Management	. 13
3.2	Municipal Solid Waste	
3.3	Commercial and Industrial Waste	
3.4	Construction, Demolition and Excavation Waste	
3.5	Hazardous Wastes	. 16
3.6	Wastewater and Sewage sludge	
3.7	Agricultural Waste	. 18
3.8	Radioactive Waste	
3.9	Cross boundary Movement of Waste	. 19
3.10	Role of Landfill in the Management of Residual Waste	. 21
4	Future Waste Management	
4.1	How much waste will need to be managed in West London?	. 23
4.2	How much capacity is needed?	
4.3	What kind of facilities will be needed?	
4.4	Construction, Demolition and Excavation Wastes	
4.5	Hazardous Wastes	
5	The Sites	
6	West London Waste Plan Policies	
6.1	Policy WLWP 1 - Provisions of New Waste Management Capcacity	
6.2	Policy WLWP 2 – Safeguarding and Protection of Existing and Allocated Waste Sites	
6.3	Policy WLWP 3 – Location of Waste Development	
6.4	Policy WLWP 4 – Ensuring High Quality Development	
6.5	Policy WLWP 5 – Decentralised Energy	. 46

West London Waste Plan Adopted Plan

6.6	Policy WLWP 6 – Sustainable Site Waste Management	47
6.7	Policy WLWP 7 – National Planning Policy Framework: Presumption in Favor	ur
	of Sustainable Development	48
7	Monitoring of the West London Waste Plan	50
8	Glossary	55
9	Appendices	64
Арр	endix 1: Sustainability Objectives	65
Арр	endix 2: Existing Waste Sites in West London	66
Арр	endix 3: Supporting Assessments	70
	endix 4: General Waste Treatment Facility descriptions	
App	endix 5: Borough waste arisings and apportionments	72
App	endix 6: Descriptions of Allocated Sites	73
App	endix 7: Relationship between WLWP Plan policies and previously adopted	
	policies in Boroughs' DPDs	99

Figures & Tables

Figure 1-1: The West London Waste Plan Area1
Figure 1-2: The West London Waste Plan Area context2
Figure 1-3: The Waste Hierarchy5
Figure 3-1: West London Waste Authority MSW management route (2008 – 2012)14
Figure 3-2: Destination of hazardous waste arisings from West London (2012)17
Figure 3-3: Exports of waste out of West London by management type20
Figure 3-4: Waste sent for management to any type of facility beyond the Plan area21
Figure 4-1: Forecast Arisings and Capacity Apportionment for West London Boroughs from the London Plan (2011)24
Figure 4-2: Projected Capacity Gap between London Plan (2011) Apportionment and Existing Capacity25
Figure 4-3: Interim Capacity Gap between Existing Capacity and Arisings as forecast by the London Plan (2011)
Figure 5-1: Location Plan showing all allocated sites (Policies Map)
Table 1-1: Recycling/composting/reuse targets set in the London Plan (2011)3
Table 1-2: Timetable for the development of the West London Waste Plan
Table 3-1: West London Waste Authority management of MSW (2011-2012)14
Table 3-2: Management of CD&E waste in West London16
Table 3-3: Principal flows of waste out of West London19
Table 3-4: Waste sent to Landfill from West London in 2012, by receiving site type22
Table 4-1: Quantity of MSW and C&I waste forecast to be produced in West London & the apportionment figures from the London Plan (2011) for target years23
Table 4-2: West London Capacity Requirements for Target Years based on the London Plan (2011)26
Table 4-3 Contribution of allocated sites to meet the London Plan apportionment27
Table 5-1: Existing waste sites considered to have potential for redevelopment31
Table 5-2: Additional sites with opportunity for developing waste facilities38
Table 7-1: Monitoring programme for the West London Waste Plan52

Maps of Allocated Sites

Site 352	Twyford Waste Transfer Station, Abbey Road, Brent	34
Site 1261	Veolia Transfer Station, Marsh Road, Alperton, Brent	.34
Site 309	Greenford Reuse and Recycling Site & Site 310 Greenford Depot, Greenford Road, Greenford, Ealing	.35
Site 328	Quattro, Victoria Road, Park Royal, Ealing	.35
Site 222	Council Depot, Forward Drive, Harrow	.36
Site 331	Rigby Lane Waste Transfer Station, Hayes, Hillingdon	36
Site 342	Twickenham Depot, Langhorn Drive, Twickenham, Richmond	.37
Site 2861	Western International Market, Hayes Road, Southall, Hounslow	.38

1 The West London Waste Plan

1.1 Preparation of the Plan

1.1.1 The West London Waste Plan has been prepared jointly by the six West London Boroughs of Brent, Ealing, Harrow, Hillingdon, Hounslow and Richmond upon Thames. The area covered by the plan, and how it is split into its constituent boroughs is shown in Figure 1-1. This also shows the area covered by the Old Oak and Park Royal Development Corporation (OPDC). How the West London Waste Plan area sits within its wider regional context is illustrated at Figure 1-2.

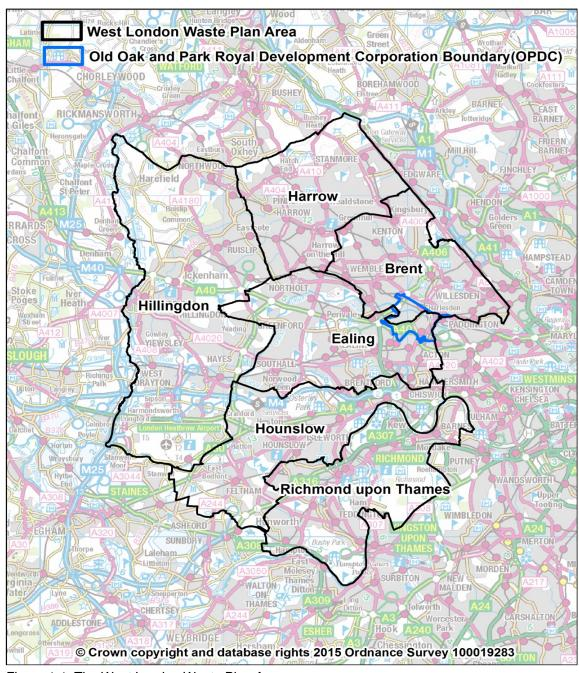


Figure 1-1: The West London Waste Plan Area

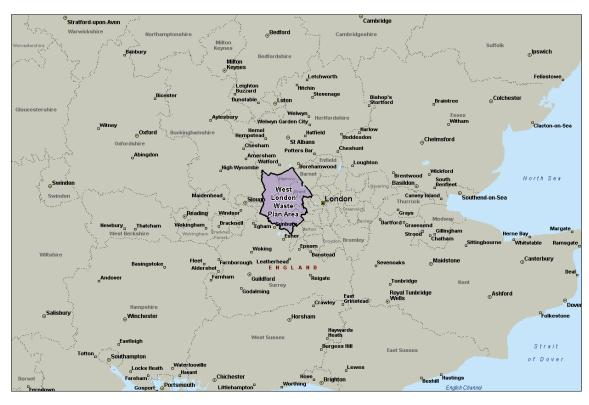


Figure 1-2: The West London Waste Plan Area context

1.2 Why Is The West London Waste Plan Needed?

1.2.1 The West London Waste Plan (the Plan) provides a planning framework for the management of all waste produced in the six Boroughs over the period to 2031. The Boroughs and the OPDC are required by Government to prepare local planning policy for waste management which needs to be in general conformity with the Mayor's London Plan. The London Plan is the Mayor of London's planning strategy for the capital that sets out targets for recycling and composting for waste from households, businesses and industry (See Table 1-1 below). At the time of preparation of this Plan the London Plan (2011)² was in force. The London Plan has been updated by the 'Further Alterations to the London Plan' (FALP) which were adopted by the Mayor in March 2015. This Plan reflects the targets and waste apportionments specified in the 2011 version. The Boroughs and the OPDC have committed to reviewing this Plan in light of FALP adoption.

² See http://www.london.gov.uk/priorities/planning/london-plan

Table 1-1: Recycling /composting/reuse targets set in the London Plan (2011)

Waste stream	2015	2020	2031
Municipal Solid Waste	45%	50%	60%
Commercial & Industrial Waste	-	>70%	-
Construction, Demolition & Excavation	-	>95%	-
Diversion of biodegradable/recyclable wastes from landfill	-	-	100%

Source: London Plan (2011)

- 1.2.2 A significant amount of waste is transferred outside of London for treatment or disposal. The London Plan (2011) aims to ensure that as much of London's waste is managed within London as practicable working towards managing the equivalent of 100% of London's waste within London by 2031.
- 1.2.3 The West London Waste Plan forms part of the Development Plan for each of the Boroughs and the Old Oak and Park Royal Development Corporation (which covers part of Brent and Ealing). This Plan supersedes certain policies in other Borough Development Plan Documents as set out in Appendix 7. The Development Plan comprises a number of development planning documents containing both specific policies for waste and sites identified for waste management. These planning documents must be in general conformity with the London Plan and pay regard to national policies and advice. Before the Plan was adopted, an independent Inspector found that it had been prepared in accordance with the Duty to Co-operate; that it satisfies legal and procedural requirements; and that it is sound.
- 1.2.4 This Plan identifies the sites allocated for waste management development in the plan area and provides policies with which planning applications for waste developments must conform. This Plan reflects the London Plan (2011) apportionment targets providing management of waste from households, business and industry in the Plan area up to 2031. The timetable for the production of the Plan and its adoption is shown in Table 1-2.

Table 1-2: Timetable for the development of the West London Waste Plan

Period	Stage of development		
January - March 2009	Issues and Options Consultation		
February - March 2011	Proposed Sites and Policies Consultation		
March - April 2014	Proposed Submission Consultation		
July 2014	Submission to the Secretary of State c/o Planning Inspectorate		
Autumn 2014	Public Examination		
July 2015	Adopted by the West London Boroughs and OPDC		

1.3 Relationship with Other Planning Strategies and the Plan's Status

- 1.3.1 The Plan is influenced by, and has to give consideration to, relevant European, national, regional and local policy in relation to waste development (both adopted and emerging). The Plan supports the implementation of the Boroughs' Sustainable Community Strategies in several ways including the three pillars of sustainable development, which underpin the Sustainable Community Strategies, as follows:
 - Social: The Plan ensures that waste is managed in a way that protects communities and their health;
 - Environmental: The Plan ensures that waste will be managed in a manner that does not harm the environment
 - Economic: The Plan seeks to provide sufficient opportunities for the management of waste that is an essential part of a high performing economy.
- 1.3.2 This Plan has the status of a statutory Local Development Document, and forms part of each borough's and OPDC Development Plan. Determination of planning applications shall be made in accordance with the Development Plan unless material considerations indicate otherwise.

European Legislation

1.3.3 The revised Waste Framework Directive [2008/98/EC]³ which has been implemented by the Waste (England and Wales) (Amended) Regulations 2012⁴ is the over-arching European Union (EU) legislation for waste. The directive requires Member States to take appropriate measures to encourage firstly, the prevention or reduction of waste and its harmfulness and secondly, the recovery of value from waste by means of recycling, re-use or reclamation or any other process with a view to extracting secondary raw materials, or the use of waste as a source of energy. This management scheme is called the waste hierarchy (see Figure 1-3), and the objective is to manage waste as near to the top of the hierarchy as possible with safe disposal of waste as a last resort. Article 28 of the Directive also requires Member States to prepare one or more waste management plans that cover its entire geographical area. Insofar as waste local plans are concerned, the key provisions relate to the waste hierarchy; protection of human health and the environment; the principles of proximity and self-sufficiency; the establishment of waste management plans; and periodic inspections.

³ Waste Framework Directive (Directive 2008/98/EC): http://eur-lex.europa.eu/LexUriServ/LexUriServ.do?uri=OJ:L:2008:312:0003:0030:en:PDF

⁴ See: http://www.legislation.gov.uk/uksi/2012/1889/made

1.3.4 The West London Waste Plan provides for the management of waste according to the waste hierarchy (Figure 1-3 below).

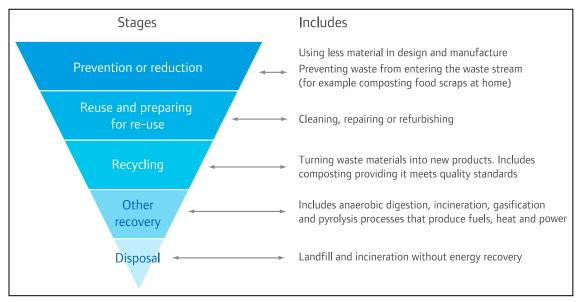


Figure 1-3: The Waste Hierarchy

National Policy

1.3.5 The planning system, as well as the waste management industry has undergone significant changes over the past few years. The National Planning Policy Framework (March 2012) sets out the national policy approach to ensuring sustainable development but does not include policy concerned specifically with the management of waste.

National Planning Policy for Waste

1.3.6 National Planning Policy for Waste⁵ sets out national objectives and guidance to be considered when producing planning policies for waste development and consideration of applications for waste development and for development that has waste management implications.

Waste Management Plan for England

1.3.7 To meet the requirement of the Waste Framework Directive for a national waste plan, in December 2013, the Government published an updated waste strategy for England in the form of a National Waste Management Plan (known as the 'Waste Management Plan for England' December 2013) along with a separate National Waste Prevention

⁵ National Planning Policy for Waste, October 2014 https://www.gov.uk/government/publications/national-planning-policy-for-waste

Plan. Production of local waste plans is also intended to contribute towards meeting this requirement.

1.3.8 Publication of the Waste Management Plan for England followed 'The Government Review of Waste Management Policy in England 2011' which was published following a comprehensive review of The Waste Strategy for England 2007. The Waste Management Plan for England provides an overview of waste management in England and fulfils Article 28 of the Waste Framework Directive mandatory requirements, and other required content as set out in Schedule 1 to the Waste (England and Wales) Regulations 2011.

Localism Act 2011 and the Duty to Co-operate

- 1.3.9 The Localism Act 2011 provides for the abolition of all Regional Spatial Strategies (RSSs), except the London Plan (2011) which is retained in the capital. The RSSs apportioned quantities of waste to be managed in each sub-regional area which generally corresponded to a Waste Planning Authority (WPA) area. WPAs outside London are no longer required to be in conformity with the now abolished RSSs or meet waste management apportionments for London. In the South East and East of England, this included provision for landfill of some residual waste from London. This means that some counties that previously considered West London's residual waste management needs when planning landfill capacity may no longer be doing so. Clearly this has a significant implication for the management of waste from London boroughs where waste is exported to be managed outside the London area. The London Plan (2011) expects London boroughs to plan for 100% net self-sufficiency in waste management by 2031, whilst recognising that there is likely to be ongoing management of waste arising in London outside of the capital, albeit in decreasing amounts.
- 1.3.10 The Localism Act 2011 introduced the 'Duty to Co-operate' requiring local planning authorities (and other public bodies) to co-operate in relation to the planning of sustainable development. All public bodies have a duty to co-operate on planning for strategic matters that have cross administrative boundary impacts. The NPPF notes the need for co-operation on strategic priorities⁷ such as the provision of infrastructure for waste management and wastewater. In carrying out their duty, the Act expects bodies to "engage constructively, actively and on an ongoing basis". In the case of West London the particular cross boundary movements of waste considered are as follows:
 - Management of residual waste
 - Management of hazardous waste

⁶ Government Review of Waste Management for England 2011 http://www.defra.gov.uk/publications/files/pb13540-waste-policy-review110614.pdf

⁷ National Planning Policy Framework 2012, paragraph 156

- 1.3.11 The extent of these movements is detailed in Section 3. In considering this, the West London Boroughs have engaged formally with the Environment Agency as well as relevant WPAs. Contact was made with all WPAs currently accepting waste from the Plan area. Emails, meetings and telephone conversations were used to exchange and confirm information on waste flows between areas and to agree significant cross boundary issues regarding the waste flows, future requirements and other, related matters. Attendance at meetings of regional groupings of Waste Planning Authorities such as the London Regional Technical Advisory Board (RTAB) (now known as the London Waste Planning Forum) and the South East Waste Planning Advisory Group (SEWPAG) provided further opportunities to discuss cross boundary issues.
- 1.3.12 Published and emerging waste planning documents of the counties concerned were also consulted to assess current and projected capacities and policies regarding accepting waste from West London in the future.
- 1.3.13 Throughout the Plan process there has been ongoing engagement with other WPAs.
- 1.3.14 Details of how the West London Boroughs engaged with bodies to meet the Duty to Cooperate requirements are contained in a separate Duty to Cooperate Schedule.

Regional Policy

- 1.3.15 The London Plan provides the regional planning framework for the six West London Boroughs and the OPDC and outlines the principal guidelines for waste development. The Government has agreed that, although Regional Spatial Strategies (RSS) for other parts of England have been revoked, the London Plan will continue to provide strategic guidance for the capital, as part of the Development Plan.
- 1.3.16 This Plan is in general conformity with the policies in the London Plan and in particular those regarding waste management. As mentioned above, this includes an apportionment of the tonnages of municipal and commercial and industrial waste to be managed by each London borough; revised targets for recycling of municipal waste; and new targets for recycling of commercial and industrial waste and recycling or reuse of construction and demolition waste and diversion of waste from landfill (see Table 1-1).
- 1.3.17 Implementation of the policies in this Plan will ensure that the Boroughs contribute towards the London Plan aim of net self-sufficiency by 2031.
- 1.3.18 In March 2015 the Mayor adopted Further Alterations to the London Plan (FALP). These include amendments to the forecast quantities of commercial and industrial (C&I) waste arising within London, based on baseline data adjusted down to reflect the findings of the national C&I waste survey of 2010. As a consequence the revised projected overall capacity shortfall identified has fallen and hence the revised Borough apportionment targets have reduced. The need for changes to this Plan in light of the FALP will be considered in due course.

Local Policy

- 1.3.19 Each borough must produce a Local Plan which replaces what was previously called the Local Development Framework or Unitary Development Plan. The Local Plan includes policies, strategies and plans, such as this Plan, and may comprise more than a single document.
- 1.3.20 This Plan has been prepared jointly by the six West London Boroughs, and is aligned with their individual Local Plans and helps deliver their Sustainable Community Strategy.

1.4 Sustainability Appraisal and Other Assessments

- 1.4.1 The Plan has been subjected to a Sustainability Appraisal (SA) during the course of its development. An SA appraises whether planning documents accord with the principles outlined in the Government's UK Sustainable Development agenda⁸ and implements the EU Strategic Environmental Assessment Directive. The SA aims to ensure that sustainability considerations are taken into account early in the process of policy development.
- 1.4.2 A Habitats Regulations Assessment (HRA), an Equalities Impact Assessment (EqIA) and a Strategic Flood Risk Assessment (SFRA) have also been undertaken as part of the development of this Plan. Appendix 3 provides details on the processes followed for each of these assessments.

1.5 Community and Stakeholder Consultation

- 1.5.1 The West London Waste Plan has been informed by consultation with statutory bodies, local organisations, key stakeholders and the wider community throughout its preparation. This has been carried out in accordance with each Borough's "Statement of Community Involvement". Initial consultation took place in January and February 2009 on the key issues which the West London Waste Plan needs to address, as set out in the West London Waste Plan Issues and Options report⁹. A wide range of responses was received at various public workshops and meetings held across the six Boroughs, and by written representations.
- 1.5.2 The Boroughs' preferred approach to deal with the issues raised, as well as a list of the proposed sites, was published for comment in February 2011 in the Proposed Sites and Policies report¹⁰. Staffed drop-in sessions in each of the six Boroughs were attended by over 120 people, with 64 people attending further meetings. In addition to responses received at these events, 248 questionnaires were completed, and a further 133

_

⁸ See DEFRA: http://sd.defra.gov.uk/what/

West London Waste Plan Issues and Options Report (February 2009) available to download from http://www.wlwp.net/documents.html

Proposed Sites and Polices Report (February 2011) available to download from http://www.wlwp.net/documents.html

additional written and email submissions were made. Two petitions containing 2,399 signatures were also submitted. A summary report on this consultation is available on the West London Waste Plan website (www.wlwp.net).

1.6 Proposed Submission WLWP

- 1.6.1 Representations were received on the Proposed Submission draft of the West London Waste Plan, including the Sustainability Appraisal and Equalities Impact Assessment during a six week period between 28 February and 11 April 2014.
- 1.6.2 All representations (which were not withdrawn) were submitted for consideration by a Planning Inspector at a formal examination. The purpose of the examination was to consider whether the Waste Plan complies with the legal and procedural requirements and is 'sound'.
- 1.6.3 Since the Planning Inspector's purpose is to answer these questions, the representations relate to legal compliance and "soundness", as set out in the National Planning Policy Framework, 2012 (NPPF). This includes being prepared in accordance with the Duty to Co-operate.
- 1.6.4 In summary, for this Plan to have been found 'sound' it passed the following tests:
 - Positively prepared the plan was prepared based on a strategy which seeks to meet objectively assessed development and infrastructure requirements, including unmet requirements from neighbouring authorities where it is reasonable to do so and consistent with achieving sustainable development;
 - Justified the plan is the most appropriate strategy, when considered against the reasonable alternatives, based on proportionate evidence;
 - Effective the plan is deliverable over its period and based on effective joint working on cross-boundary strategic priorities; and
 - Consistent with national policy the plan enables the delivery of sustainable development in accordance with the policies in the National Planning Policy Framework.
- 1.6.5 More guidance on the meaning of these terms is available from the Planning Inspectorate ¹¹ and in the National Planning Policy Framework, 2012 ¹² which outlines the requirements for Local Plans and the National Planning Policy for Waste and which provides specific guidance for planning for sustainable waste management.

¹² See: https://www.gov.uk/government/uploads/system/uploads/attachment_data/file/6077/2116950.pdf

¹¹ See: http://www.planningportal.gov.uk/uploads/pins/dpd_brief_guide_examining.pdf

Public Examination

- 1.6.6 Following submission, the Secretary of State appointed a Planning Inspector to hold an independent examination of the Plan. This examination included public hearings which took place between 7 and 10 October 2014.
- 1.6.7 Further information, including the Inspector's Report, can be obtained via the website: www.wlwp.net.
- 1.6.8 The West London Waste Plan document and an accompanying, Sustainability Appraisal and Equalities Impact Assessment are available for download via the West London Waste Plan website at: www.wlwp.net. Hard copies are also available to view at:
 - 1. Libraries across the six Boroughs; and
 - 2. Local Council Offices across the six Boroughs.
- 1.6.9 All other submission documents, including the evidence base, are available for download. The West London Boroughs seek to ensure that all reports are accessible to everyone and will offer assistance to those who are blind or partially sighted or do not speak English fluently.

1.7 Planning applications for waste management facilities

- 1.7.1 The West London Waste Plan is the primary policy framework against which planning applications for waste management facilities in the West London Boroughs and the OPDC area are assessed. In the first instance developers should use the plan to guide them in identifying suitable sites to accommodate new waste management facilities. These site allocations are also supplemented by development management policies which provide a framework to assess the acceptability of individual proposals. Developers should also consider requirements and policies within the following documents before submitting a planning application for a waste management facility in West London:
 - National policy and guidance, including that relating to waste management;
 - Borough and OPDC Local Development Documents;
 - London Plan;
 - Mayor of London Order (2008); and
 - Supplementary Planning Guidance from the Mayor or relevant Supplementary Planning Documents from the Boroughs.
- 1.7.2 Certain types of waste development need to be referred to the Mayor. Under the Mayor of London Order (2008) the Mayor has powers to take a decision on the following types of waste development applications as follows:

- Waste development to provide an installation with capacity for a throughput of more than 5,000 tonnes per annum of hazardous waste, 50,000 tonnes per annum of waste or occupying more than one hectare.
- Waste development that does not accord with one or more provisions of the Local Plan (including this Plan) and either occupies more than 0.5 hectares or has capacity for more than 20,000 tonnes per annum of waste or 2,000 tonnes per annum of hazardous waste.

1.8 West London Waste Authority

- 1.8.1 The West London Waste Authority (WLWA) is the statutory Waste Disposal Authority for the six West London Boroughs and as such is solely responsible for the transport, treatment and disposal of municipal solid waste (MSW) collected by the Boroughs. The WLWA is not responsible for Commercial and Industrial Waste (C&I), Construction, Demolition and Excavation Waste (CD&E) or forms of non-municipal hazardous waste.
- 1.8.2 The WLWA and its constituent Boroughs consulted on and subsequently adopted a Joint Municipal Waste Management Strategy ¹³in 2005. The strategy sets out the future waste and recycling plans and targets for the Authority and each of the six Boroughs to 2020. This was updated in 2009.

11

¹³ See: WLWA Draft Joint Municipal Waste Management Strategy, September 2005 http://westlondonwaste.gov.uk/about-us/waste-strategy/

2 Vision and Objectives of the Plan

2.1 Vision

- 2.1.1 The unique characteristics of West London, as well as the key challenges and opportunities that have been identified in developing the Plan, have fed into the vision of the Plan, which is supported by its aims and objectives.
- 2.1.2 The vision of the Plan sets out how the Boroughs wish to see waste managed in West London by 2031. Its formulation has been informed by national, regional and local guidance along with the views of key stakeholders and the evidence base that underlies the Plan.

West London Waste Plan Vision

Over the period to 2031, the West London Waste Plan area will have made provision for enough waste management facilities of the right type and in the right locations to provide for the sustainable management of waste guided by the waste hierarchy to achieve net self-sufficiency and meet the needs of local communities. It will seek to do so, in a progressive manner, whilst protecting the environment, stimulating the economy and balancing the needs of West London's communities.

2.2 Strategic Objectives

2.2.1 The West London Waste Plan strategic objectives underpin the achievement of the vision and were developed in response to the key issues for West London and responses received through community consultation.

West London Waste Plan Strategic Objectives

- To identify sufficient land for the management of the six Boroughs' pooled waste apportionment as set out in the London Plan (2011), including safeguarding existing waste sites and maximising their use as waste management sites and to provide for the sustainable management of an amount of waste equivalent to the amount arising within the Plan Area.
- 2. To ensure that waste is managed as far up the waste hierarchy as possible, by encouraging the minimisation of waste and the use of waste as a resource.
- 3. To reduce the impact of waste management on climate change by encouraging the use of sustainable transport and new, clean technologies, whilst seeking to locate waste management facilities as close to waste sources as practicable.
- 4. To ensure that, through appropriate policies, waste facilities meet the highest standards possible of design, construction and operation to minimise adverse effects on local communities and the environment.
- 5. To support the key aims and objectives of Brent, Ealing, Harrow, Hillingdon, Hounslow and Richmond's Sustainable Community Strategies.

3 Existing Waste Management

3.1 Existing Waste Management

- 3.1.1 West London produces, and is expected to continue to produce, a significant quantity of waste. This section looks at the different types of waste being generated in West London and how it is currently being managed, along with future trends which allowed the West London Boroughs and the OPDC to determine the polices and sites needed to facilitate the development of the sustainable infrastructure required to meet the London Plan (2011) waste apportionment figures (Table 4-2) and net self sufficiency. The main types of waste produced include:
 - Municipal Solid Waste
 - Commercial and Industrial Waste
 - Construction, Demolition & Excavation Waste
 - Hazardous Waste
 - Wastewater and Sewage Sludge

It should be noted that the London Plan (2011) apportionment targets are for municipal and commercial & industrial wastes, including the hazardous element of both, only.

3.2 Municipal Solid Waste

- 3.2.1 Municipal Solid Waste (MSW) in the West London Boroughs is managed by the WLWA and includes household waste, kerbside collected recyclables, green waste and waste and recyclables collected at household waste recycling centres.
- 3.2.2 As the statutory body responsible for managing MSW generated in the West London Boroughs, the WLWA has in place long term contracts for the management of this waste. The main objective of the contracts is to end the landfilling of residual municipal waste. The contracts involve the management of up to 390,000 tonnes of MSW per year¹⁴.
- 3.2.3 Since 2008 there has been a steady decline in MSW sent to landfill from the Plan area, both in terms of the total tonnage sent and the percentage this represents of the area's total waste stream. Figure 3-1 below uses financial year data since 2008 and shows the different waste management routes used for the MSW stream. Note that the material initially sent to Materials Recovery Facilities (MRFs) is then sent on for management via other waste management routes.

¹⁴ See WLWA website for further detail http://westlondonwaste.gov.uk/about-us/where-your-waste-goes/

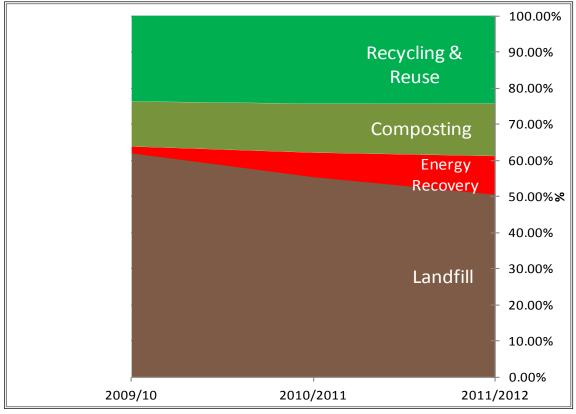


Figure 3-1 West London Waste Authority MSW management (2009 – 2012) Financial years

Source: WLWA

3.2.4 In 2012 the WLWA and its constituent Boroughs dealt with around 657,000 tonnes of MSW, excluding abandoned vehicles. Of this total some 154,000 tonnes was recycled, 90,000 tonnes was composted, and 93,000 tonnes was sent to MRFs from which waste went on to other routes. Ultimately, 413,000 tonnes was sent either to Energy from Waste (EfW) or to landfill sites in Oxfordshire and Buckinghamshire (just over 80% by rail from the WLWA's transfer stations in Brentford and South Ruislip). See Table 3-1 below.

Table 3-1: WLWA management of Municipal Solid Waste 2012
Calendar year (tonnes rounded to nearest 000 and percentages rounded)

Municipal Solid Waste management	Tonnes	Percentage
Recycling	154,000	23
Composting	90,000	14
Energy from Waste	117,000	18
Landfill	296,000	45
TOTAL	657,000	100

3.2.5 From 2009/10 increasing quantities of waste, not recycled or composted, have been diverted from landfill by sending it to EfW. The WLWA has a contract to send residual waste to the Lakeside Energy from Waste plant near Slough, until 2034/35. This contract has an annual tonnage of 25,000 tonnes until 2014/15 when for one year the tonnage increases to 45,000 tonnes. The following year (2015/16) the tonnage increases to 90,000 tonnes and remains at that level until the final year of the contract. In addition materials sent to certain MRFs in the Plan area are then sent to recycling, EfW and landfill respectively. The tonnages of these outputs are included in Table 3-1 and Figure 3-1 above (by financial year). This illustrates how the dominance of landfill has been broken by use of other management routes so that less than 50% of waste managed by the WLWA was actually landfilled in 2012 (calendar year).

3.3 Commercial and Industrial Waste

3.3.1 The most recent and comprehensive national Survey of C&I waste arisings ¹⁵ took place in 2009. This survey estimated that West London produced 845,000 tonnes of C&I waste during that year, which is a reduction of 621,000 tonnes (42%) on the previous C&I Survey conducted in 2002/03 (this estimated that 1,466,000 tonnes of C&I waste was produced). Work carried out to underpin the London Plan (2011)'s apportionment targets has estimated that West London produced 1,299,000 tonnes of C&I waste in 2009 and for the purposes of consistency, this estimate has been used in the Plan. However the proposed Further Alterations to the London Plan (FALP) propose aligning the C&I waste baseline and forecasts with the national survey results. If the FALP is adopted as proposed, this would mean a significant fall in projected arising of this waste stream.

3.4 Construction, Demolition and Excavation Waste

- 3.4.1 A detailed study of arisings¹⁶ has been undertaken which estimated that just over 3 million tonnes of Construction, Demolition and Excavation waste (CD&E) waste is produced in West London each year. This is managed at sites within and beyond West London. This estimate is based on consideration of previous national surveys and analysis of data within the most recent Environment Agency Waste Data Interrogator (EA WDI).
- 3.4.2 According to the EA WDI 2012, around 776,000 tonnes of CD&E was imported for management at facilities within West London in 2012. This estimate is based on an analysis of waste managed at sites permitted for the management of waste by the Environment Agency, and does not account for aggregate production nor uses of CD&E in development (e.g. as an engineering material) which are exempt from the need for a permit. Table 3-2 below shows the management of CD&E waste in West London based on 2012 data from the EA Waste Data Interrogator.

DEFRA: Commercial and Industrial Waste Survey 2009 Final Report (May 2011) http://archive.defra.gov.uk/evidence/statistics/environment/waste/documents/commercial-industrial-waste101216.pdf

¹⁶ CDEW Baseline, Forecast & Target Setting Paper Final Issue v1.0 27.02.14, BPP Consulting

Table 3-2 Management of CD&E waste in West London 2012

	CD&E Arising in West London	CD&E Imported into West London	Total	
Managed at permitted sites within West London	>331,000	776,000	1.107million	
Managed at permitted sites beyond West London 411,000		N/A	N/A	
Total	742,000	N/A	N/A	

Source: EA Waste Data Interrogator 2012

3.5 Hazardous Wastes

3.5.1 Hazardous wastes are categorised as those that are harmful to human health, or the environment, either immediately or over an extended period of time. They range from asbestos, chemicals, and oil through to electrical goods and certain types of healthcare waste. A detailed study of arisings¹⁷ has been undertaken which found the following:

- In 2012, West London produced just over 88,000 tonnes of which approximately 85% was exported for management
- At the same time 20,000 tonnes was imported from outside the Plan area
- Overall the Plan Area achieved 40% net self sufficiency in 2012
- Hazardous waste requires a range of specialist facilities for treatment and disposal, but it is not anticipated that substantial additional need for new capacity locally will arise and so land allocations specifically for the development of additional hazardous waste management capacity have not been identified in this Plan.

Estimate of Baseline, Forecast, Management & Flows for Hazardous Waste Arising in west London Final issue v1.0 27.02.14, BPP Consulting

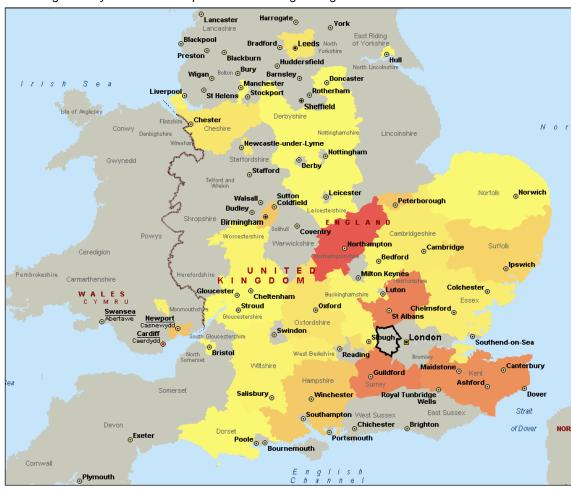


Figure 3-2 - Destination of hazardous waste arisings from West London (2012)

Increasing intensity of colour corresponds to increasing tonnage sent.

Source: EA Hazardous Waste Interrogator (HWI) 2012 & EA Waste Data Interrogator 2012

3.5.2 In 2012, West London Boroughs exported hazardous waste to 38 different destinations across England, with the main ones being Northamptonshire, Hertfordshire, Surrey and Kent. The primary destinations of hazardous waste exported out of London generated in West London are shown in Figure 3-2 above.

3.6 Wastewater and Sewage sludge

3.6.1 Thames Water Limited is responsible for wastewater and sewage sludge treatment in London and, as part of this responsibility, it manages key pieces of sewerage infrastructure, including a number of sewage treatment works (STW). The majority of wastewater in West London is either treated at Mogden STW in Isleworth or Beckton STW in East London. During 2010, these facilities generated over 100,000 tonnes of sewage sludge (dry solids) with all of this sludge being recovered in some way either through incineration with energy recovery, recycled to agricultural land or used for land restoration.

3.7 Agricultural Waste

- 3.7.1 The Environment Agency Waste Data Interrogator (WDI) indicates that in 2012, a total of 7,236 tonnes of waste from agricultural sources (EWC¹⁸ chapter 02 01) in West London was managed at waste management sites with Environmental Permits reporting through the WDI and 99% of this was managed through treatment. However this figure doesn't include waste types which are known to be produced on farms recorded in the WDI under other waste codes. The main types of this type of waste include:
 - Agricultural packaging such as plastic film;
 - End of Life vehicles such as tractors;
 - Tyres; and
 - Asbestos construction waste.

Nor does it include waste managed through routes other than permitted sites. However, in light of the predominantly urban character of the Plan area there are limited opportunities for the production of this waste stream and so its management is not considered to be an issue needing specific consideration in this Plan.

3.8 Radioactive Waste

- 3.8.1 Limited information is available regarding the generation of radioactive waste in West London, with no arisings records held by either the Environment Agency or the Department of Energy and Climate Change. A detailed study of arisings 19 has been undertaken which found the only identified sources that may generate small amounts of low level radioactive waste (LLW) and very low level radioactive waste (VLLW) are at 21 locations across the Boroughs including hospitals, universities, research facilities and a few commercial operations.
- 3.8.2 Most radioactive waste produced by minor waste producers is not reported in the UK Inventory²⁰ as it is either low volumes of LLW that can be disposed of by "controlled burial" at landfill sites under special licence, or low volume VLLW that is disposed within the MSW and C&I waste streams. As separate recording of VLLW production or management is not required it is not possible to quantify how much is managed from the Plan area. It is possible that some VLLW is managed at the Hillingdon clinical waste incinerator along with other wastes. The nearest available landfill accepting LLW is a nationally strategic site in Northamptonshire. In addition a High Temperature Incinerator in Fawley, near Southampton has some capability to deal with these types of waste. These facilities are preferred for use than sending it to the national LLW disposal facility near Drigg, Cumbria.

¹⁸ EWC = European Waste Classification

¹⁹ Review of Radioactive Waste Arising in West London Final Issue, BPP Consulting

²⁰ See https://www.nda.gov.uk/ukinventory/

3.8.3 There is no apparent market appetite or demand for a LLW management facility to be developed in the Plan area and so the practice of exporting those quantities that may be produced for management elsewhere is likely to continue. In light of this, the Plan does not include specific policies to cover such development.

3.9 Cross boundary Movement of Waste

3.9.1 Whilst around 1 million tonnes of West London's own waste is managed within the West London Boroughs, waste also moves into and out of the Plan area for management. It is important to assess the level of this cross boundary movement of waste and to identify potential implications for the West London Waste Plan during the Plan period, particularly to meet the 'Duty to Co-operate'.

Table 3-3: Exports of waste out of West London by management type, 2012

	Tonnes	Principal Destination	Principal Management Route
Municipal Solid Waste (from WDF)	415,000	Bucks (35%) Oxon (33%) Slough (24%)	Landfill Landfill EfW
Commercial and Industrial Waste (from WDI +)	537,000	Bucks (33%) M Keynes (32%) Slough (15%) LB Southwark (6%) LB Bexley (5%) Herts (4%) NLWP (3%) Surrey (1%)	Landfill Landfill Co-Incineration Treatment Treatment Landfill Treatment Landfill
Construction, Demolition and Excavation Waste (from WDI)	412,000	Bucks (26%) M Keynes (24%) Slough (19%) Herts (11%) LB Greenwich (7%) NLWP (5%) Surrey (5%) Oxon (4%)	Landfill Landfill Landfill Landfill Treatment Treatment Landfill Landfill
TOTAL	1.36 million		

NB: CD&E value excludes substantial quantities managed through activity that do not require permits

- 3.9.2 Around 1.3 million tonnes of West London's waste were exported out of London in 2012. This comprises Municipal Solid Waste (MSW), Commercial and Industrial Waste (C&I), Construction, Demolition and Excavation Waste (CD&E) and certain types of hazardous waste. A proportion of this waste is handled by the WLWA. Table 3-3 above shows the level of exports or flows out of the West London area.
- 3.9.3 Landfill accounted for less than three quarters of the movements of all waste out of the Plan area in 2012 as shown in Figure 3-3 below which, while varying from year to year, is following a reducing trend.

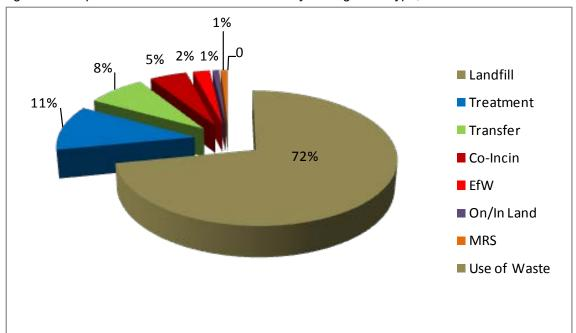


Figure 3-3: Exports of waste out of West London by management type, 2012

Source: WDI 2012

- 3.9.4 Figure 3-4 below illustrates that the majority of waste exported in 2012 was sent to Buckinghamshire (31%), Milton Keynes (20%), Slough (19%) followed by Oxfordshire (11%) with the bulk of the remaining 19% divided between 6 other authorities. This has changed significantly from previous years when Bedfordshire received substantial quantities of waste for landfilling (just under 200,000 tonnes in 2011).
- 3.9.5 A high level totalling exercise of WDI 2012 data alone indicates that of the 2.37 million tonnes of waste received by permitted sites in West London from within the capital, up to 1.3 million tonnes is imported from beyond the West London area. This compares with 132,000 tonnes of waste arising in West London that is exported for management within the rest of London (equivalent to 10% of the quantity of waste imported into West London from the rest of London). This demonstrates the significant contribution facilities within West London already make to the management of London's waste and overall target of achieving net self sufficiency by 2031.

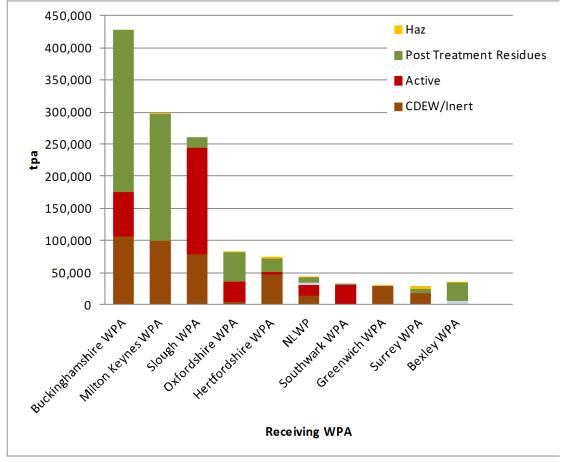


Figure 3-4: Waste sent for management to any type of facility beyond the Plan area

NB: All 'active' i.e. biodegradable waste sent to landfill must be pre-treated in compliance with the Landfill Directive

Source: WDI 2012 plus EA Pollution Inventory

3.10 Role of Landfill in the Management of Residual Waste

- 3.10.1 Landfill disposal accounted for approximately 1,143,000 tonnes of waste arising in West London in 2012, with 90% of that exported to landfill facilities outside of the Plan area. The remaining 107,400 tonnes was managed at Harmondsworth Landfill located in the southwest of the London Borough of Hillingdon.
- 3.10.2 There are several different types of landfill, all of which play a different role in helping to manage waste from West London. Generally these are categorised by the types of waste they can accept for disposal. Table 3-4 below shows the types and amounts of waste sent to landfill from West London in 2012
- 3.10.3 Non-hazardous landfill usually receives residual MSW and C&I waste plus inert CD&E waste that is used for engineering and operational purposes, whereas inert landfill only receives inert waste from the CD&E waste stream. Hazardous waste landfills are highly specialised and only accept certain hazardous waste, while stable, non-reactive hazardous waste (SNRHW) (e.g. asbestos) sent to non-hazardous landfill can be deposited in an area specifically designed to accept SNRHW isolated from biodegradable waste.

Table 3-4 Waste sent to landfill from West London in 2012, by receiving site type

Type of waste received by site	Tonnes
Hazardous (SNRHW) via Separate Cell	5,459
Non Hazardous	1,079,915
Inert	57,655
Total	1,143,029

Source: WDI & HWI, 2012

4 Future Waste Management

4.1 How much waste will need to be managed in West London?

- 4.1.1 The London Plan (2011) sets a target for London of becoming net self-sufficient in the management of waste by 2031. To help achieve this target each borough has been given a share of London's total MSW and C&I waste to manage (called the borough's "apportionment" figure) for which it must identify sufficient and suitable potential waste management sites for the development of waste management capacity. The West London boroughs have pooled their apportionments and will meet the collective apportionment figures through this Plan.
- 4.1.2 MSW and C&I waste arisings projections are also included in the London Plan (2011). These figures were considered the most up-to-date for West London at the time and were also used by the Mayor to determine the apportionment figures. The waste arisings and apportionment figures for West London are displayed in Table 4 -1 below. Figure 4 -1 below shows the forecast arisings plotted against capacity apportionment targets from 2011 to 2031. It should be noted that CD&E wastes are not included in the waste projections but hazardous wastes from MSW and C&I sources are. These wastes are discussed in paragraphs 4.4 and 4.5 below.

Table 4-1: Quantity of MSW and C&I waste forecast to be produced in West London and the apportionment figures from the London Plan (2011) for target years

	2011	2016	2021	2026	2031
MSW arisings (tonnes per annum)	798,000	826,000	852,000	879,000	900,000
C&I waste arisings (tonnes per annum)	1,287,000	1,258,000	1,240,000	1,233,000	1,236,000
Total (MSW and C&I waste) arisings (tonnes per annum)	2,085,000	2,084,000	2,092,000	2,112,000	2,136,000
London Plan (2011) Apportionment (tonnes per annum)	1,399,000	1,595,000	1,798,000	2,019,000	2,250,000

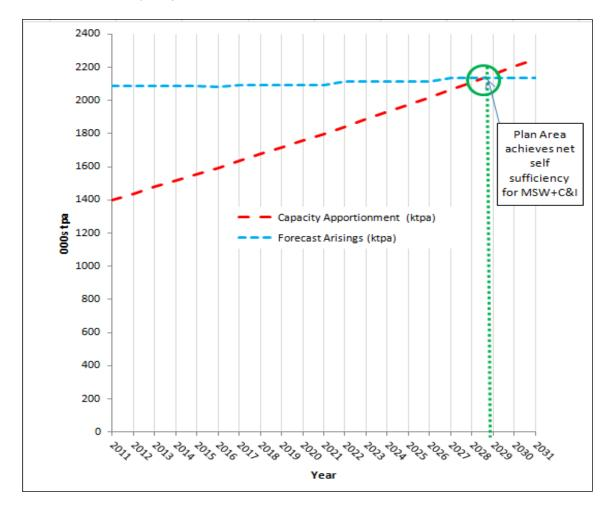


Figure 4-1: Forecast arisings and capacity apportionment for West London Boroughs as set out in the London Plan (2011)

4.2 How much capacity is needed?

London Plan 2011 apportionment

- 4.2.1 The West London Waste Plan was prepared in accordance with the waste projections and apportionment figures contained in the London Plan (2011). The West London Boroughs are not required to meet the individual MSW and C&I waste apportionment figures in the London Plan (2011) separately as long as the total combined apportionment figure is addressed. This will require the delivery of sites and capacity as set out in the Plan.
- 4.2.2 Currently, West London has a range of sites where the management of MSW & C&I waste is taking place. The intention of the Plan is to prioritise the use of the existing sites in West London, including redevelopment of some waste management sites and depots, and then adding some new sites for waste management uses, as necessary.
- 4.2.3 Existing waste management capacity (excluding any landfill) in West London is 1.64 million tonnes per annum including both waste processing sites and the recycling

undertaken at household waste and recycling centres (see Appendix 2). Subsequently, additional waste management facilities will need to be developed in West London during the Plan period up to 2031 to address the 'gap' between the apportionment target and the waste management capacity that currently exists (see Figure 4-2 below). Table 4-2 below sets out the existing and projected waste management capacity in West London and the additional capacity required to address the apportionment 'gap' for target years.

2400 2200 2000 Capacity Gap 1800 1600 1400 000s tpa Capacity Apportionment (ktpa) 1200 Existing Capacity (ktpa) 1000 800 600 400 200 2015

Figure 4-2 Projected capacity gap (in pink) between London Plan (2011) apportionment and existing capacity

NB vertical red line indicates point at which apportionment exceeds existing capacity

4.2.4 For the six West London Boroughs to meet the London Plan (2011) apportionment targets for MSW & C&I waste, additional capacity of 162,000 tonnes by 2021, 383,000 tonnes by 2026 and 614,000 tonnes by 2031 will be needed (see Table 4-2 below). To determine what area of land will be required to provide this additional capacity, an average capacity of 65,000 tonnes per annum per hectare was used to calculate the

amount²¹ based on the range of possible processes and their processing intensity.

- 4.2.5 The London Plan (2011) does not prescribe the specific waste management technologies, their scale, or the number that will need to be implemented across London. Accordingly, the West London Waste Plan also does not take a prescriptive approach to what types of waste management facilities/technologies are required. This approach allows for innovation in the management of waste to be incorporated into proposed development in West London.
- 4.2.6 The land required to meet the apportionment capacity gap is also displayed in Table 4-2 below. This shows that by 2031, West London Boroughs will need to have an additional 9.4 hectares of land available for waste management.

Table 4-2: West London Ca	apacity Require	ements for 7	arget Years	based on the	London Plan
(2011)					
	2011	2016	2021	2026	2031

	2011	2016	2021	2026	2031
Apportionment (tonnes per annum)	1,399,000	1,595,000	1,798,000	2,019,000	2,250,000
Total existing waste management capacity (tonnes per annum) ²²	1,636,000	1,636,000	1,636,000	1,636,000	1,636,000
Additional capacity required to meet the apportionment (tonnes per annum)	0	0	162,000	383,000	614,000
Land required to address the capacity gap (hectares)	0	0	2.5	5.9	9.4

- 4.2.7 To meet this land requirement, eight existing waste sites (accounting for 12.32 hectares) have been identified as suitable and available for redevelopment. An additional 3.20 hectares of land currently not developed for waste management use has also been identified as suitable and deliverable (see Section 5 for details of the sites).
- 4.2.8 Overall, it is thus estimated that within West London there are at least 15.52 hectares of land suitable and deliverable for development for additional waste related uses. This exceeds the notional land requirements of the London Plan (2011) apportionment targets and creates some flexibility in the Plan should some sites not come forward for development during the lifetime of the Plan. Annual monitoring of the Plan helps to assure that provision of capacity remains sufficient for the Plan period. The table below shows how the contribution of the allocated sites to the capacity required to meet the

²¹ Calculations based on 'Table 4A.7 - throughput and land take of different types of facilities' from the London Plan (2008) and further discussions and agreement with the GLA in 2013.

²² This assumes that existing capacity remains constant via the operation of the safeguarding policy

London Plan (2011) apportionment has been calculated.

Table 4-3: Contribution of allocated sites to meeting the London Plan Apportionment

Site Name	Included Area (ha)	Potential contribution @ 65,000t/he (tpa)	Existing Contribution (tpa)	Potential additional contribution
	Col1	Col2	Col3	Col4
		Col1 x 65,000	From WDI	Col2 minus Col3
Twyford Waste Transfer Station	1.24	80,600	22,714	57,886
Veolia/Brent Transfer Station & Depot	2.71	176,150	82,691	93,459
Greenford Depot (inc HWRC)	1.783	115,895	35,610	80,285
Rigby Lane Waste Transfer Station	0.91	59,150	25,280	33,870
Twickenham Depot	2.67	173,550		173,550
Quattro, Victoria Road, Park Royal	0.7	45,500		45,500
Forward Drive Depot	2.31	150,150	25,780	124,370
Western International Market	3.2	208,000		208,000
Total	15.523	1,008,995		816,920

Providing for the Plan area waste before net self sufficiency is achieved

4.2.9 National Planning Policy for Waste has a stated expectation that development plan documents should make provision for all waste arising within the Plan area. In this case the London Plan (2011) apportionment trajectory only aims for self sufficiency at 2029 (Figure 4 -1 above). Before that date a shortfall of capacity between forecast arisings and existing capacity is indicated if the apportionment targets are met on a progressive basis as suggested by the London Plan. This is illustrated in Figure 4-3 below. The pink section shows the theoretical gap were provision to be solely driven by the London Plan trajectory. The maximum amount per annum it represents is around 470,000 tonnes reducing from 2016 when planned provision to meet the apportionment target would start to kick in.

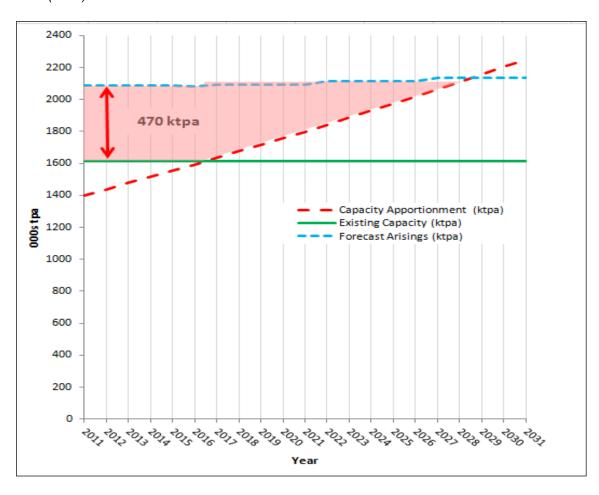


Figure 4-3 Interim Capacity Gap between Existing Capacity and Arisings as forecast by London Plan (2011)

4.2.10 The following arrangements will operate in the interim. Firstly a long term contract for MSW has been entered into by the WLWA. This will involve the export of up to 300,000 tonnes per annum to an EfW facility in South Gloucestershire. In addition the WLWA has a contract to supply a minimum annual tonnage of 25,000 tonnes to Lakeside EfW plant until 2014/15 when the tonnage increases to 45,000 tonnes. The following year (2015/16) the tonnage increases to 90,000 tonnes and remains at that level until the final year of the contract in 2034/5. While this export of material to generate energy is not countable towards the apportionment targets under the terms of the London Plan (2011) it will account for the bulk of the shortfall. In addition around 70,000 tonnes of waste (as refuse derived fuel) may be sent to the Slough Heat & Power facility or exported abroad for energy recovery. So in total 460,000 tonnes per annum are accounted for to address the apparent shortfall. It should be emphasised that these arrangements reflect actual arrangements put in place and are not a strategy developed as part of the Plan-making process. However the fact that such long term arrangements catering for significant quantities of West London's waste exist, cannot be ignored.

4.3 What kind of facilities will be needed?

- 4.3.1 A range of different waste management facilities may be required to provide for management of waste within West London, including recycling, composting and energy recovery. Modern waste management facilities utilise clean technologies and are subject to stringent regulation and monitoring of their operations and impacts. Innovative design and architecture are important to ensure facilities are acceptable and sensitive to their settings, although many technologies can be housed in an industrial building similar in appearance to a warehouse. Appendix 4 to this report gives a brief description of most of the principal waste treatment technologies.
- 4.3.2 It is important that modern methods of dealing with waste are found which also produce value-added, usable outputs (including fuel, heat and power). Waste management facilities should be seen positively, as an opportunity rather than a 'bad neighbour', as they can be co- located with developments and industry to provide heat, power and other beneficial products potentially attractive to industrial, commercial and residential developments.
- 4.3.3 The West London Waste Plan identifies sites for general waste management use and sets out policies to ensure development is suitable for the site and its surrounding land uses. The Plan is designed to be flexible to allow for developments and improvements in waste management technologies and the changing habits of consumers and waste producers. Any planning application for additional waste management capacity will be considered against the West London Waste Plan policies, including those of the London Plan, and other relevant policies and material considerations and be subject to public consultation.

4.4 Construction, Demolition and Excavation Wastes

4.4.1 Construction, Demolition and Excavation (CD&E) waste is a large waste stream within London, although it is not included within the London Plan (2011) apportionment target assigned to boroughs. Work undertaken in support of the Plan has established that the Plan area has a substantial quantity of processing capacity for this waste stream and that the London Plan (2011) city-wide targets of 95% recycling and reuse by 2020 are close to being met. This is expected to continue into the future and accordingly no allocations are made in this plan for facilities dealing specifically with such wastes. However the evidence also indicates that it is not possible for the more specific target of 80% of that recycling to be met in the form of aggregates by 2020 due to the lack of suitable waste. The preference in West London is to ensure more on-site recycling and re-use on construction sites together with effective use of existing waste management sites and the appropriate provision of facilities at mineral extraction sites to ensure adequate provision of treatment capacity for this waste stream, In particular, policy encouragement is given to development of capacity for the production of material suitable for use as substitutes for virgin materials, such as recycled aggregates.

4.5 Hazardous Wastes

4.5.1 Policy 5.19 of the London Plan (2011) states that the Mayor will prepare a Hazardous Waste Strategy for London and will work in partnership with the boroughs, the Environment Agency, industry and neighbouring authorities to identify the capacity gap

for dealing with hazardous waste and to provide and maintain direction on the need for hazardous waste management capacity. This policy also directs that existing hazardous waste sites should be safeguarded unless compensatory provision is made. In January 2014 the Mayor released a report²³ to help inform London's hazardous waste management capacity requirements and planning policy for the next iteration of the London Plan (FALP) adopted in 2015. This study is a non-statutory document and sets out the Mayor's understanding of London's hazardous waste management arrangements.

4.5.2 Work undertaken in support of the Plan²⁴ has established that the Plan area has a moderate level of capacity for this waste stream with a number of sites managing hazardous waste within the Plan area. Other flows have been tracked with the general finding being that waste of this type travels within 1.5 hours of the Plan area for treatment. The resilience of these flows has been confirmed by contacting the appropriate receiving authorities. It is not anticipated that a substantial local need for new capacity will arise and so land allocations specifically for the development of additional hazardous waste management capacity have not been identified in this Plan. However Policy WLWP 1 is included to encourage the development of further capacity where it is identified as being needed in the regional context. Planning applications for new hazardous waste facilities will be determined in the same way as applications for all waste management facilities and the capacity of hazardous waste facilities is monitored closely to establish whether additional provision is required at a later date.

²³ London's Hazardous Waste A Report For The Mayor Of London, January 2014

Estimate of Baseline, Forecast, Management & Flows for Hazardous Waste Arising in west London Final issue v1.0 27.02.14, BPP Consulting

5 The Sites

- 5.1.1 In accordance with the criteria outlined in National Planning Policy for Waste, the West London Waste Plan identifies eight sites which ensures adequate waste management provision for the lifetime of the Plan. The sites have been subjected to a detailed evaluation and assessment which is summarised in an accompanying report on the site selection process²⁵. A description of the sites allocated in the Plan is included in Appendix 6.
- 5.1.2 The Plan identifies 15.52 hectares considered to be suitable and available on existing and new sites for future waste management located as per Figure 5-1 below. Table 5-1 sets out existing sites capable of redevelopment to expand existing capacity, while Table 5-2 refers to additional sites that may be developed for waste management purposes. Maps showing the location of the sites and their boundaries are also provided.
- 5.1.3 In order to retain flexibility and avoid stifling innovation, the Plan does not dictate which type of waste management technology could be developed in which location. Any proposal for development at any of the allocated sites will be considered against its consistency with all the polices of this Plan, as well as other policies included in the wider Development Plan for that area at that time. This means that it is possible that detailed assessment may reveal that certain proposals may not prove to be acceptable in certain locations as their predicted impacts on the surroundings cannot be adequately mitigated. However all the allocated sites have been assessed as broadly suitable for the development of additional waste management capacity that would count towards meeting the London Plan apportionment.

WLWP Site Selection and Assessment Process – Summary Report February 2014 http://www.wlwp.net/documents.html

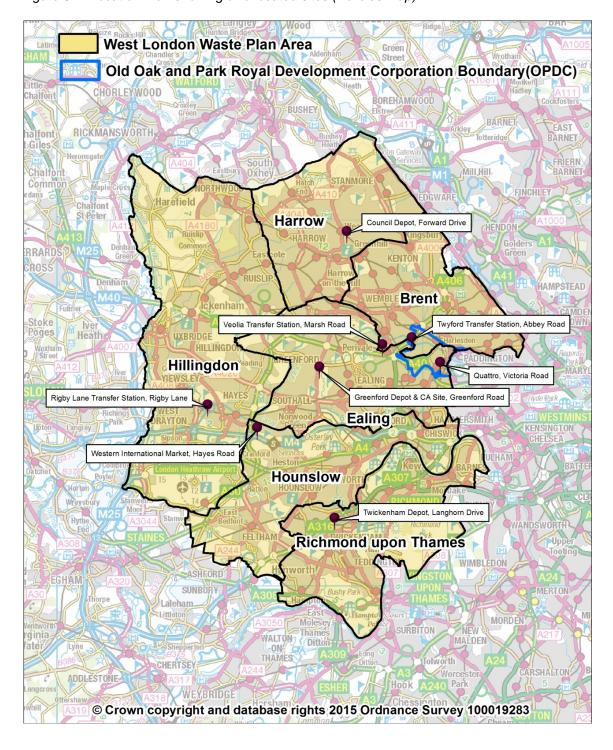


Figure 5-1: Location Plan showing all allocated sites (Policies Map)

Table 5-1: Existing waste sites considered to have potential for redevelopment²⁶

Site Number	Description	Site Type	Site Area (ha)	Borough
352	Twyford Waste Transfer Station	Transfer Station	1.24	Brent (OPDC)**
1261	Veolia Transfer Station, Marsh Road	Transfer Station	2.71	Brent
309*	Greenford Reuse & Recycling Site	Transfer Station	1.78	Ealing
310*	Greenford Depot, Greenford Road	Depot Facility		
328#	Quattro, Victoria Road, Park Royal	Transfer Station	0.7	Ealing (OPDC)**
222	Council Depot, Forward Drive	Depot Facility	2.31	Harrow
331	Rigby Lane Waste Transfer Station	Transfer Station	0.91	Hillingdon
342	Twickenham Depot	Depot Facility	2.67	Richmond
Total			12.32	

^{*}These two sites are contiguous and part of a larger site: for the purposes of the Plan, they are considered a single consolidated site

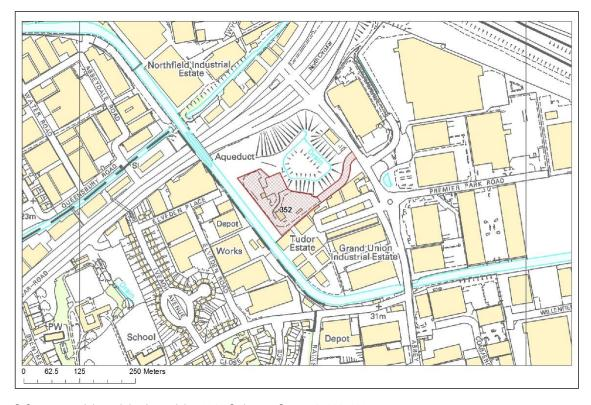
High Speed 2 (HS2)

5.1.4 It should be noted that one of the allocated sites - Quattro at Victoria Road - has been identified by HS2 Ltd as requiring safeguarding under the HS2 Safeguarding Direction. This means that if HS2 proceeds it will only become available from 2024 for waste management uses, following its use to host a construction compound. The site has been included to provide a contingency capacity for the latter period of the Plan although it is not essential to meeting the apportionment targets of the London Plan (2011).

^{**} Falls within Old Oak and Park Royal Development Corporation area


[#] This site is subject to an HS2 Safeguarding Direction and will not be available from 2017 until 2024

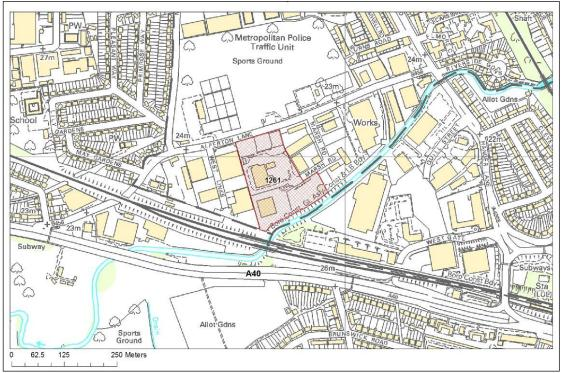
²⁶ 'Redevelopment' means changing existing waste management arrangements such that an increase in the site's recovery capacity is achieved.



Site 352 Twyford Waste Transfer Station, Abbey Road, Brent

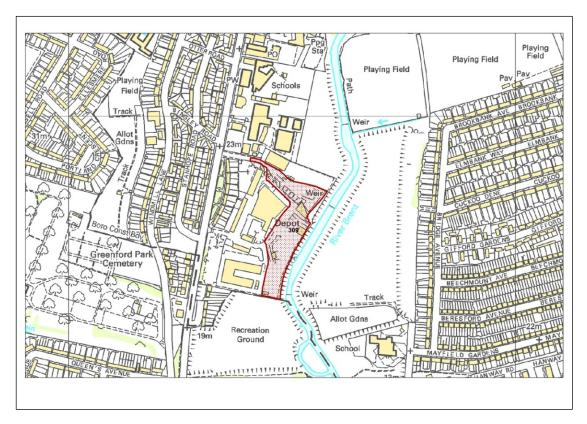
 $\ensuremath{\text{@}}$ Crown copyright and database rights 2013 Ordnance Survey 100019283





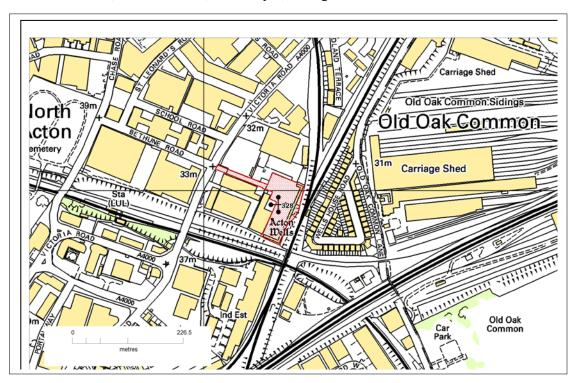
© Crown copyright and database rights 2013 Ordnance Survey 100019283

Site 309 Greenford Reuse & Recycling Site & Site 310 Greenford Depot, Greenford Road, Greenford, Ealing

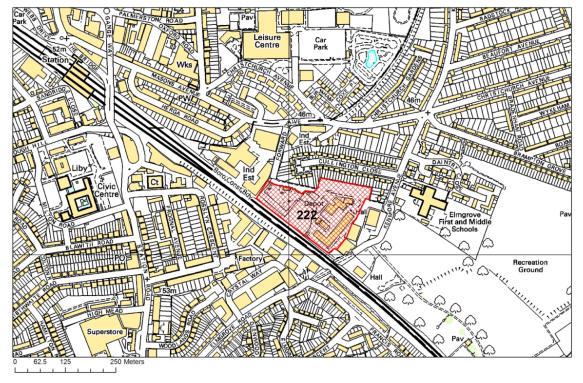


© Crown copyright and database rights 2013 Ordnance Survey 100019283

Site 328 Quattro, Victoria Road, Park Royal, Ealing

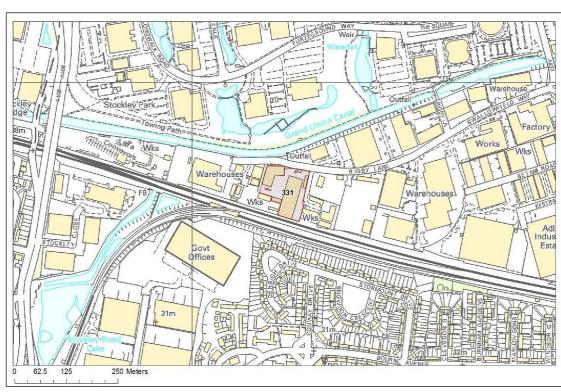


© Crown copyright and database rights 2013 Ordnance Survey 100019283



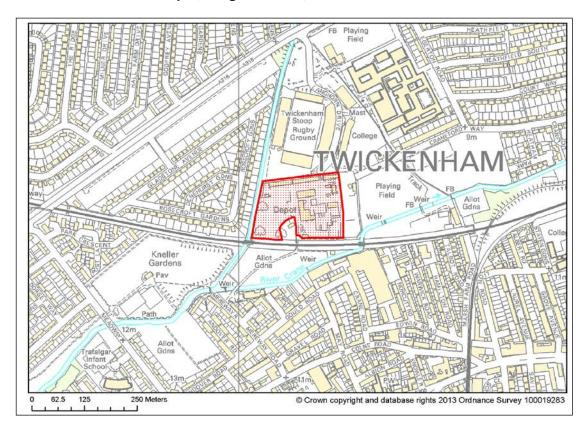
Site 222 Council Depot, Forward Drive, Harrow

© Crown copyright and database rights 2013 Ordnance Survey 100019283



Site 331 Rigby Lane Waste Transfer Station, Hayes, Hillingdon

[©] Crown copyright and database rights 2013 Ordnance Survey 100019283

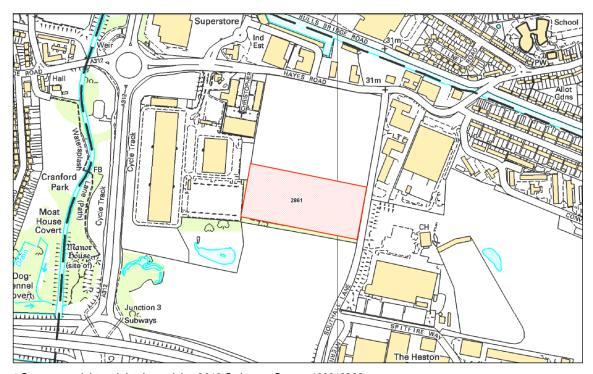


Site 342 Twickenham Depot, Langhorn Drive, Twickenham, Richmond

Table 5-2: Additional sites with opportunity for developing waste facilities

Site Number	Site Name	Site Area (ha)	Borough
2861	Western International Market	3.20	Hounslow
Total		3.20	

Site 2861 Western International Market, Hayes Road, Southall, Hounslow



©Crown copyright and database rights 2013 Ordnance Survey 100019283

6 West London Waste Plan Policies

6.1 Policy WLWP 1 – Provision of New Waste Management Capacity

- 6.1.1 The following policy is aimed at delivering the necessary minimum amount of additional waste management capacity of the right type and at the right time. Developments are to accord with all parts of the development plan unless material considerations indicate otherwise. Particular attention will be given to avoiding unacceptable harm to the environment and adverse effects on the well-being of communities.
- 6.1.2 In respect of Municipal Solid Waste (MSW), and Commercial and Industrial Waste (C&I), the main requirement arising out of the London Plan (2011) is to meet the stated apportionment for the six West London Boroughs combined. This is the principal aim of the policy. However, the current London Plan (2011) projections indicate that net self-sufficiency would not be achieved until 2029 for London as a whole. In the interim, there would be a gap between the quantity of eligible existing capacity within West London (the apportionment baseline of 1.64 million tpa) and the quantity of MSW and C&I waste forecast to arise in West London. In these circumstances, the provision of capacity to manage the requisite London Plan tonnages at a faster rate than indicated is encouraged. The expectation is that substantive provision would be made on allocated sites (Policy WLWP 2) in the first instance. Any such provision should be consistent with the waste hierarchy.

Policy WLWP 1 - Provision of New Waste Management Capacity

Apportioned Waste – Municipal Solid Waste & Commercial and Industrial Waste:

Over the period to 2031, there is a need for about 614,000 tonnes of additional annual capacity to meet the apportionment set in the London Plan (2011). This is to be delivered on the allocated sites identified in Policy WLWP 2 as follows:

- 162,000 tonnes in the period up to 2021
- A further 221,000 tonnes (total 383,000 tonnes) in the period 2021 to 2026
- A further 231,000 tonnes (total 614,000 tonnes) in the period 2026 to 2031

The requirement is for capacity in the re-use, recycling, and other recovery categories.

Provision over and above the tonnages required to meet the London Plan (2011) apportionment and of a nature similar to that identified above will be encouraged where this would contribute towards net self-sufficiency.

Provision should be made in accordance with the waste hierarchy²⁷, and this should be addressed and justified as a pre-requisite of any grant of planning permission.

39

²⁷ Provision would not constrain movement up the waste hierarchy

Non apportioned Waste:

Development of management capacity will be supported in principle that contributes towards net self sufficiency across the Plan area for:

- a. Construction, Demolition and Excavation Waste in accordance with the waste hierarchy with particular support for the production of material suitable for use as substitutes for virgin materials such as recycled aggregates; and
- b. Hazardous waste treatment capacity that accords with any hazardous waste.

6.2 Policy WLWP 2 – Safeguarding and Protection of Existing and Allocated Waste Sites

- 6.2.1 A list of all the sites that are in existing waste management use in the West London Boroughs and OPDC area can be found in Appendix 2. These safeguarded sites form an essential resource for dealing with all waste streams within the Plan area and protection of these sites minimises the need for any additional sites, and so they are all safeguarded. This also ensures general conformity with Policy 5.17 G (a) and paragraph 5.82 of the London Plan (2011). Policy WLWP 3 provides support for waste development proposals on existing sites.
- 6.2.2 The sites in Table 5-1 are those existing sites that are considered to have particular potential for redevelopment for future waste capacity expansion, including alternative forms of waste management that could result in waste moving up the hierarchy. Table 5-2 contains the additional site that is allocated in the Plan for future waste management facilities. The protection of these sites is required to ensure the West London Boroughs' pooled apportionment targets are met and thereby demonstrate general conformity with the requirement of the London Plan (2011).
- 6.2.3 The policies of this Plan apply to the existing management capacity for hazardous waste and to proposals for additional capacity for the management of hazardous waste.

Policy WLWP 2 – Safeguarding and Protection of Existing and Allocated Waste Sites

Land accommodating existing waste management uses in West London will be protected for continued use for waste management ²⁸.

Existing waste management sites are those sites managing waste which are lawfully permitted to do so as set out in Appendix 2. The latest list of existing waste management sites will be found in Authority Monitoring Reports. Safeguarded existing permitted facilities and allocated sites will be shown on the Policies Maps associated with each Borough's Local Plan.

Existing sites which have been allocated as having the potential for capacity expansion by redevelopment (Table 5-1) and new sites with potential for development for waste management facilities (Table 5-2) are also be safeguarded.

To ensure no loss in existing capacity, re-development of any existing waste management sites must ensure that the quantity of waste to be managed is equal to or greater than the quantity of waste for which the site is currently permitted²⁹ to manage, or that the management of the waste is being moved up the waste hierarchy.

Development for non-waste uses will only be considered on land in existing³⁰ waste management use, or land allocated in Table 5-2 if compensatory and equal provision of capacity for waste, in scale and quality, is made elsewhere within the West London Boroughs*.

6.3 Policy WLWP 3 – Location of Waste Development

- 6.3.1 To ensure conformity with the London Plan (2011), the Plan identifies 15.52 ha of land for the development of waste management facilities to meet the pooled apportionment for the six West London Boroughs up to 2031.
- 6.3.2 All existing waste management sites in the six Boroughs and OPDC area, allocated existing sites with potential for redevelopment, and new allocated sites are safeguarded for waste management uses under this Plan, unless an equal and compensatory suitable, acceptable and deliverable site can be provided, or there is an appropriate level of movement up the waste hierarchy.
- 6.3.3 The Plan identifies the safeguarded existing sites and sites considered appropriate and suitable for waste management development as set out in Table 5-1 and Table 5.2. Policy WLWP 3 sets out the key criteria against which planning applications for waste management capacity will be determined.
- 6.3.4 Policy WLWP 3 also sets out the circumstances under which development proposed on unallocated or new sites may also come forward.
- 6.3.5 Assessments of ongoing requirements for capacity to meet the London Plan apportionment will take account of the most recent monitoring of the implementation of the Plan.

^{*} This includes the Old Oak and Park Royal Development Corporation area within the London Boroughs of Brent and Ealing

²⁹ "permitted" = granted planning permission

³⁰ As stated in paragraph 5.14 the Quattro site is subject to HS2 safeguarding direction and therefore may be expected to be developed as an exception to this policy until 2024

Policy WLWP 3 - Location of Waste Development

Waste development proposals on existing waste management sites³¹ and the sites listed in Table 5-2 will generally be supported, provided that the proposals comply with the development plan for the area.

Waste development on other sites will be supported in principle if the proposals comply with the other WLWP policies and the Boroughs' and the OPDC's adopted development plans, and:

- a. It can be demonstrated that the development cannot be delivered at any available and suitable existing waste management site within the Borough or OPDC area³² where the development is proposed and at the sites listed in Tables 5-1 and 5-2; and
- b. In the case of facilities proposed for the management of MSW and C&I waste, identified sites in Tables 5-1 and 5-2 have not come forward and it can be demonstrated that there will be a shortfall in the waste management capacity required to meet the Boroughs' joint apportionment target as specified in Policy WLWP 1; and
- c. There is no adverse cumulative effect, when taken together with existing waste management facilities, on the well-being of the local community, including any significant adverse impacts against the WLWP sustainability objectives (see Appendix 1); and
- d. The proposed site meets the criteria set out in the subsequent WLWP Policies if applicable.

6.4 Policy WLWP 4 – Ensuring High Quality Development

6.4.1 Modern waste management facilities should bring a benefit to the community and environment. Policy WLWP 4 provides a range of criteria to ensure developers consider and mitigate the impacts of their development on the environment, the community and the appearance of the local area. Developments should also comply with the London Plan, any relevant Borough or OPDC Local Plans, Development Management Policy documents, Site Allocations and Area Action Plans.

³¹ Existing waste management sites are those sites managing waste which are lawfully permitted to do so as set out in Appendix 2. The latest list of existing waste management sites will be found in Authority Monitoring Reports.

³² Prospective developers are encouraged to contact the local planning authority for pre-application advice on suitability of existing sites. Suitability may be taken to mean capable of accommodating the type and scale of activity proposed including consideration of any specific requirements that arise from the Plan policies and operational needs.

- 6.4.2 As a general principle, all waste management developments are expected to complement the surrounding area and act as a good neighbour to all existing and proposed uses³³ on neighbouring land and in the vicinity.
- 6.4.3 Noise, litter and all other emissions (including those to air and water) must be adequately controlled so as not to cause any adverse impact on the surrounding area. Developers are expected to submit details of proposed control measures with any planning application. Where proposals involve operations which could result in fugitive emissions (e.g. noise, dust, litter etc.) there is an expectation that such operations will be properly contained and normally this will be achieved by enclosing operations within a covered building enclosed with vertical sides with defined access and egress points³⁴.
- 6.4.4 Developers are expected to have actively considered innovative and sustainable design approaches to ensure that the development is in accordance with best practice and complements the local area in terms of topography, landscape and setting. Where necessary a Design and Access statement should be submitted to set out matters which include how the facility complements the local area and ensure that there is no significant effect on existing transport facilities, Public Rights of Way, or public safety.
- 6.4.5 Where sites include, or are likely to have an impact on the setting of a heritage asset, including archaeology, it should be demonstrated that the development will conserve the asset. Where the site has potential to include assets with archaeological interest, such as if it is in an archaeological area identified in a local plan or may affect a site recorded on the Greater London Historic Environment Record, an appropriate desk based assessment and where necessary, a field evaluation, is required to accompany the planning application. Where such assessment and evaluation confirms a significant archaeological interest then appropriate mitigation by design or investigation is also required.
- 6.4.6 The road network within West London is often congested and therefore proposals must demonstrate active consideration of transport modes other than by road. There must not be any significant or unacceptable adverse impacts on the local road network or other road users, in terms of congestion or parking associated with the development. Proposals should demonstrate that adequate parking for all vehicles is available on site.

Proposed uses are those which have been granted planning permission and those allocations set out in adopted DPDs on neighbouring land and in the vicinity

³⁴ Proposed control measures including the possible full enclosure of the waste handling (including processing and storage) operations where the site is located within an Air Quality Management Area (AQMA). The potential for waste handling activities to adversely affect air quality will depend both on the nature of materials and the processes to which they will be subjected. The requirement for full enclosure will take into account the likely impact that the waste handling operations will have on the achievement of the objectives of the relevant AQMA designation. Advice on the application of this requirement to a specific proposal should be sought from the local planning authority at pre-application stage

- 6.4.7 If the proposed waste management development is required to have an Environmental Impact Assessment, then a Health Impact Assessment is also required.
- 6.4.8 The management of waste in accordance with the waste hierarchy is a key element of European, national and regional policy. The West London Boroughs and the OPDC support the increased management of wastes as far up the hierarchy as possible and each of the six Boroughs and the OPDC has a commitment to waste minimisation and recycling/reuse. Waste minimisation is also an important issue to the residents and community within West London.
- 6.4.9 The West London Boroughs and the OPDC support the use of local, reclaimed, renewable, recycled and low environmental impact materials in construction and estate management. Their details should be considered and included within the sustainable design and construction statement. Materials should be sourced from within 100km from the site, where available and appropriate.
- 6.4.10 Development should not exacerbate flood risk and should take place in accordance with the Environment Agency's policies on the protection of groundwater.

Policy WLWP 4 - Ensuring High Quality Development

All waste development proposals will be required to demonstrate, for both the construction and operational phases of the development, that:

- Development will be permitted only where it can be shown that unacceptable impact to local amenity will not arise from the construction and operation of a facility;
- Adequate means of controlling noise, vibration, dust, litter, vermin, odours, air and water-borne contaminants and other emissions are incorporated into the scheme;³⁵
- c. The development is of a scale, form and character appropriate to its location and incorporates a high quality of design, to be demonstrated through the submission of a Design and Access statement³⁶ as appropriate;
- d. Active consideration has been given to the transportation of waste by modes other than road, principally by water and rail and this has been incorporated into the scheme or proven not to be practicable;

³⁶ Not all developments will need a Design and Access Statement - the need for such a statement is specified in legislation and reflected in local validation lists

³⁵ Where necessary, this is to be demonstrated through the submission of noise, air, odour and vibration surveys, impact assessments and proposed mitigation measures

- e. Transport directly and indirectly associated with the development will not exceed the capacity of the local road network or result in any significant;
- f. Adverse impact on the amenities of the area. Where necessary, this is to be demonstrated by a Transport Assessment³⁷;
- g. An appropriate BREEAM³⁸ or CEEQUAL³⁹ rating, as specified in Borough and OPDC development plans, will be achieved;
- h. The development has no significant adverse effects on local biodiversity and it can be demonstrated that there will be no significant adverse impacts or effects on the integrity of an area designated under the "Habitats Directive";
- There would not be a significant impact on the quality of surface and groundwater. The development incorporates the principles of Sustainable Drainage Systems (SUDS) unless evidence is provided to justify alternative drainage methods;
- j. There will be no increased flood risk, either to the immediate area or indirectly elsewhere. Where necessary⁴⁰, this is to be demonstrated by a Flood Risk Assessment;
- k. Green Travel Plans have been considered, where appropriate⁴¹;
- The site does not contain features, or will not lead to substantial harm to, or loss of significance of, any heritage assets such as conservation areas, archaeological sites, listed buildings etc;
- m. There is no foreseeable adverse impact on health, and where necessary this is to be demonstrated by a Health Impact Assessment.

In addition:

n. Adjacent development proposals which would prevent or prejudice the use of safeguarded sites for waste purposes will be resisted unless suitable

³⁷ It should be assumed that waste management proposals will require a Transport Assessment although the need for one should be confirmed with the Highway Authority at the earliest opportunity

³⁸ BREEAM: Building Research Establishment Environmental Method – an established method of assessing, rating and certifying the sustainability of buildings. www.breeam.org

³⁹ CEEQUAL: Civil Engineering Environmental Quality Assessment and Award Scheme – a UK industry evidence scheme for assessing environmental and sustainability performance in civil engineering, infrastructure, landscaping and public realm projects. www.ceequal.comb

⁴⁰ As specified by the National Planning Practice Guidance

⁴¹ It should be assumed that waste management proposals will require a Green Travel Plan although the need for one should be confirmed with the Highway Authority at the earliest opportunity

alternative provision is made.

o. Applications shall provide details of the management arrangements for residues arising from any waste management facility.

6.5 Policy WLWP 5 – Decentralised Energy

- 6.5.1 New waste management and recycling methods can offer more efficient use of resources than existing waste management methods. Waste management facilities can also contribute to the provision of decentralised energy by providing heat and power for use in domestic and industrial processes.
- 6.5.2 The London Plan and national planning policy guidance encourages boroughs to take opportunities for the development of combined heat and power technologies.

Policy WLWP 5 – Decentralised Energy

All waste management facilities that are capable of directly producing energy or a fuel must secure, where reasonably practicable:

- a. The local use of any excess heat in either an existing heat network or through the creation of a new network;
- b. The use of biogas/syngas in Combined Heat and Power facilities, either directly through piped supply or indirectly through pressurisation and transport;
- c. The use of any solid recovered fuel in Combined Heat and Power facilities or as a direct replacement for fossil fuels in London; or
- d. Any other contribution to decentralised energy in London.

Where it is demonstrated that the provision of decentralised energy is not economically feasible or technically practicable, the development shall not preclude the future implementation of such systems.

Energy from Waste facilities will only be considered where it can be demonstrated that they qualify as a recovery operation as defined in the Waste Framework Directive. Proposals for Energy from Waste should demonstrate that they will not compromise the management of waste in accordance with the waste hierarchy requirement of the Waste Framework Directive.

6.6 Policy WLWP 6 – Sustainable Site Waste Management

- 6.6.1 The management of waste in accordance with the waste hierarchy is a key element of European, national and regional policy. The West London Boroughs and OPDC support the increased management of wastes as far up the hierarchy as possible and each of the six Boroughs and OPDC has a commitment to waste minimisation and recycling/reuse. Waste minimisation is also an important issue to the residents and community within West London.
- 6.6.2 The West London Boroughs and OPDC support the use of local, reclaimed, renewable, recycled and low environmental impact materials in construction and estate management. Their details should be considered and included within the sustainable design and construction statement and the Site Waste Management Plans. Materials should be sourced from within 100km from the site, where available and appropriate.
- 6.6.3 Site Waste Management Plans are intended to do the following:
 - Describe each type of waste expected to be produced
 - Estimate the quantity of each type of waste
 - Identify the waste management action for each type of waste including re-using, recycling, recovery or disposal.

Once the development has commenced the developer should ensure the following takes place with respect to the plan:

- Review and update the plan
- Record quantities and types of waste produced
- Record the types and quantities of waste that have been:
- Reused (on or off site)
- Recycled (on or off site)
- Sent of other forms of recovery (on or off site)
- Sent to landfill
- Otherwise disposed of.

The Site Waste Management Plan should be updated to reflect the progress of the project.

Policy WLWP 6 – Sustainable Site Waste Management

To encourage sustainable waste management, waste management developments will be permitted where it can be demonstrated that:

- At least 10% of the materials or products used in the construction and operation of the development are re-used or recycled and sourced from within 100km from the site;
- Construction, demolition and excavation wastes are minimised and then reused or recycled on site, where practicable and environmentally acceptable;
- Site Waste Management Plans are comprehensive and capable of being delivered; and
- d. Where on-site management of waste is not possible, active consideration has been given to the transportation of construction, demolition and excavation wastes away from the site by modes other than road, principally by water and rail and this has been incorporated into the scheme or proven not to be practicable.

6.7 Policy WLWP 7 – National Planning Policy Framework: Presumption in Favour of Sustainable Development

6.7.1 The National Planning Policy Framework 2012 introduced the presumption in favour of sustainable development which applies to waste development.

Policy WLWP 7 – National Planning Policy Framework: Presumption in Favour of Sustainable Development

When considering development proposals, Boroughs and OPDC will take a positive approach that reflects the presumption in favour of sustainable development contained in the National Planning Policy Framework. They will always work proactively with applicants jointly to find solutions which mean that proposals can be approved wherever possible, and to secure development that improves the economic, social and environmental conditions in the area.

Planning applications that accord with the policies in this waste plan (and, where relevant, with policies in neighbourhood plans) will be approved without delay, unless material considerations indicate otherwise.

Where there are no policies relevant to the application or relevant policies are out of date at the time of making the decision then the Borough or OPDC will grant permission unless material considerations indicate otherwise – taking into account whether:

a. Any adverse impacts of granting permission would significantly and

West London Waste Plan Adopted Plan

demonstrably outweigh the benefits, when assessed against the policies in the NPPF taken as a whole; or

b. Specific policies in the NPPF indicate that development should be restricted.

7 Monitoring of the West London Waste Plan

7.1 Monitoring Mechanisms and Indicators

- 7.1.1 The implementation and effectiveness of the Plan's policies are reported each year in each of the Boroughs' and OPDC's Authority Monitoring Reports. Monitoring involves the collation of data to check progress against the Plan's objectives and implementation of the Plan's policies. For example, this mechanism enables the West London Boroughs and the OPDC to compare quantities of waste actually produced with those forecast and to monitor development on the sites identified in the Plan. The Boroughs can then consider whether the allocation of sites is sufficient and whether the Plan needs reviewing and updating.
- 7.1.2 The indicators to be used to report progress for each borough, the OPDC and the six combined West London Boroughs (including the OPDC) comprise:
 - · Quantity of each type of waste produced;
 - Capacity (maximum permitted throughput in tonnes per annum) of new waste management facilities given planning permission in the previous year:
 - separately for MSW, C&I and CD&E
 - recycling and composting
 - o other recovery
 - o landfill;
 - Additional waste management capacity (maximum permitted throughput in tonnes per annum) on:
 - o sites allocated within the West London Waste Plan, and
 - o non-allocated sites:
 - Loss of waste management capacity on:
 - o sites identified as contributing to the London Plan (2011) apportionment
 - o other sites;
 - The quantity (maximum permitted throughput in tonnes per annum) of consented capacity that is actually active in any given year - active being accepting waste;
 - The quantity (maximum permitted throughput in tonnes per annum) of consented capacity that is under construction in any given year;

- The quantity of municipal waste (tonnes) managed in the following ways:
 - o Re-use;
 - o recycling;
 - o Composting
 - o other recovery;
 - landfilled (showing whether management took place within or beyond the Plan area (where known);
- Comparison of MSW and C&I waste that is recovered compared with the apportionment targets set out in the London Plan (2011). This should show whether management took place within or beyond the Plan area (where known);
- Tonnage of CD&E waste managed, showing management method and whether management took place within or beyond the Plan area (where known);
- The quantity of recycled aggregates produced and other waste which could be used in place of primary materials following processing (in the Plan area);
- Tonnage of hazardous waste produced and managed, showing if management took place within or beyond the Plan area;
- Amount of energy produced and delivered using waste as a fuel source; and
- Other indicators that may be decided to measure performance against policies and/or the Sustainability Indicators set out in the Sustainability Appraisal.
- the number of sites consented that offer non-road transport options, the number of those sites where such options have been implemented and the total tonnage transported through non-road options (where known).

- 7.1.3 Where monitoring identifies that there is a major failure to meet the targets for waste management within the Plan area the six West London Boroughs and the OPDC will seek to identify the reasons why this is occurring and take effective management measures to rectify any problems that may put delivery of the Plan's strategy at risk. The triggers for such an investigation are included in Table 7-1.
- 7.1.4 Table 7-1 indicates how the policies of the Plan are monitored.

Table 7-1 – Monitoring programme for the West London Waste Plan

WLWP Policy & Strategic Objective	Indicator	Reason	Delivery	Delivery Agency	Trigger for review of Plan/policy
Policy WLWP 2 & 3 Objectives 1, 2, 5	Number and capacity of safeguarded sites and amount of any compensatory land provided	To ensure no loss of waste capacity in the West London area	The planning process	Local Authorities Waste industry Developers	The waste management capacity provided by existing and allocated sites falls to a level 10% below or rises to a level 10% above that required by the London Plan apportionment.
Policy WLWP 4 Objectives 1, 3, 4, 5	Number, type and capacity of waste facilities approved and completed at safeguarded sites and new identified sites Impact of new sites measured using: 1. Number of sites failing to comply with any relevant environmental permit 2. Number of enforcement complaints breaches of conditions 3. Negative impact/damage to heritage	Compliance with sequential policy approach To ensure adequate waste capacity is being provided To ensure sites are not causing harm to the environment or communities including heritage assets	The planning process and combined private and public initiatives to provide waste management developments	West London Waste Authority Waste industry	1. 10% of existing sites are failing to comply with any relevant environmental permit. 2. Substantiated complaints regarding permitted waste sites exceed one per borough or OPDC in any six month period. 3. Breaches of conditions exceed one per borough or OPDC in any six month period. 4. One existing waste site

WLWP Policy & Strategic Objective	Indicator	Reason	Delivery	Delivery Agency	Trigger for review of Plan/policy
	asset or setting				causes a negative impact or damage to a heritage asset or setting (confirmed by Historic England).
Policy WLWP 5 Objectives 1, 3, 5	Amount of energy produced and delivered	To ensure compliance with the aims of the London Plan (2011) and prescribed carbon savings	Through the planning and permitting process.	Local Authorities Waste industry Developers	One existing permitted thermal treatment facility operating without harnessing energy
Policy WLWP 6 Objectives 1, 2, 5	Amount of construction waste sent to landfill	To monitor progress towards Plan strategy of zero waste to landfill.	Use of Site Waste Management Plans; monitoring and enforcement of these and planning conditions	West London Boroughs & OPDC	Amount of construction waste sent to landfill (for non-engineering purposes) exceeds London Plan landfill diversion targets
Policy WLWP 7 Objectives 1, 5	The success of the implementation of Policy WLWP 7 will be dependent on the success of implementation of all other policies	To ensure compliance with the NPPF	Through the planning process	Developers West London Boroughs & OPDC	N/A

7.2 The Boroughs and OPDC carry out appropriate inspections of waste facilities when investigating compliance with planning conditions and possible breaches of planning control.

7.3 Review of the West London Waste Plan

7.3.1 The Plan will be reviewed following adoption of the Further Alterations to the London Plan (FALP) and any other changes to the policies of the London Plan and at least every five years. In part this is to ensure that the Plan is still meeting the apportionment requirements of the London Plan (2011) and to take into account any changes to waste management capacity and the need for the identified sites.

8 Glossary

Term/Acronym	Definition
Anaerobic Digestion (AD)	A process whereby biodegradable material is broken down in the absence of air (oxygen). Material is placed into a closed vessel and in controlled conditions it breaks down into digested material and biogas.
Apportionment	Please see 'London Plan (2011) Apportionment'.
Area Action Plan	Type of Local Development Document focused on a specific location or area which guides development and improvements. It forms one component of a Local Plan.
Autoclave	A method of sterilisation. Waste is loaded into a rotating sealed cylinder and the biodegradable fraction of this waste is then broken down by steam treatment into a homogeneous 'fibre'.
Biodegradable	Biodegradable materials are generally organic, such as plant and animal matter. They can be chemically broken down by naturally occurring micro-organisms into simpler compounds. Waste which contains organic material can decompose producing bio-gas (methane) and other by-products.
Biodegradable Municipal Waste (BMW)	Waste from households and similar that is capable of undergoing natural decomposition such as paper and cardboard, garden and food waste. Typically BMW makes up around 68% of residual municipal solid waste (MSW).
Biogas	Biogas is a gaseous fuel, especially methane, produced by the fermentation of organic matter
Civic Amenity Site (CAS)	Facilities where members of the public can bring a variety of household waste for recycling or disposal. Materials accepted include, for example: paper, plastic, metal, glass and bulky waste such as tyres, refrigerators, electronic products, waste from DIY activities and garden waste. These sites are also known as 'HWRCs' (Household Waste Recycling Centres), or 'RRCs' (Reuse and Recycling Centres).
Climate Change	Regional or global-scale changes in historical climate patterns arising from natural and/or man-made causes that produce an increasing mean global surface temperature.
Clinical Waste	Waste arising from medical, nursing, veterinary, pharmaceutical, dental or related practices, (where risk of infection may be present).
Combined Heat and Power (CHP)	The use of heat (usually in the form of steam) and power (usually in the form of electricity). The heat can be used in the form of hot water to serve a district-heating scheme while power is generally supplied to the National Grid.

Term/Acronym	Definition
Commercial and Industrial Waste (C&I)	Waste arising from business and industry. Industrial waste is waste generated by factories and industrial sites. Commercial waste is waste produced from premises used for the purpose of a trade or business or for sport, recreation or entertainment and arising from the activities of traders, catering establishments, shops, offices and other businesses. Commercial and Industrial waste may, for example, include food waste, packaging and old computer equipment.
Composting	A biological process which takes place in the presence of oxygen (i.e. it is aerobic) in which organic wastes, such as garden and kitchen waste are converted into a stable granular material. This material (compost) can be applied to land to improve soil structure and enrich the nutrient content of the soil.
Construction, Demolition and Excavation Waste (CD&E)	Waste arising from the construction, maintenance, repair and demolition of roads, buildings and structures. It is mostly composed of concrete, brick, stone and soil, but can also include metals, plastics, timber and glass. Generally collected in skips or trucks.
Department for Communities and Local Government (DCLG)	Government department with overall responsibility for, amongst other things, the planning system.
Department for the Environment Food and Rural Affairs (DEFRA)	Government department with national responsibility for waste management policy amongst other things.
Development Management Document	A set of criteria-based policies in accordance with the Local Plan, against which planning applications for the development and use of land and buildings will be considered. Also known as Site Development Policies.
Energy from Waste (EfW)	Energy that is recovered through thermally treating waste. EfW is also used to describe some thermal waste treatment plants.
Energy Recovery	The combustion of waste under controlled conditions in which the heat released is captured to provide hot water and steam (usually) for electricity generation (see also Recovery). For waste sent to energy from waste plants to qualify as recovery they should meet the R1 formula specified in the revised Waste Framework Directive.
Environment Agency (EA)	Environmental regulatory authority formed in 1996, that issues and monitors compliance with environmental permits. Referred to as a 'pollution control authority'

Term/Acronym	Definition
European Waste Catalogue (EWC)	A comprehensive listing of all wastes. Wastes are categorised using a 6 digit code which identifies the source of the waste. For example, EWC code 20.01.01 is paper and cardboard, separately collected from municipal waste, whereas 20.03.01 is mixed municipal waste. The full catalogue can be downloaded from: http://eurlex.europa.eu/LexUriServ/LexUriServ.do?uri=CONSLEG:2000D 0532:20020101:EN:PDF
Environmental Permit (EP)	A permit issued by the Environment Agency to regulate the operation of a waste management activity. Formerly known as a Waste Management Licence or PPC permit.
Examination	Process presided over by an Inspector appointed by the Secretary of State; this can consist of hearing sessions, or consideration of written representations to consider whether the policies and proposals of the local planning authority's Local Development Documents are sound. Only persons who have made representations seeking change to a Local Development Document at the submission stage are entitled to an oral hearing at the examination.
Gasification	The thermal breakdown of organic material by heating waste in a low oxygen atmosphere to produce a gas. This gas may then be used to produce heat/electricity or as a fuel/feedstock.
Greater London Authority (GLA)	Strategic citywide government for London. It is made up of a directly elected Mayor – the Mayor of London – and a separately elected Assembly – the London Assembly.
Green Belt	A planning designation intended to check the unrestricted sprawl of large built-up areas; to prevent neighbouring towns from merging into one another; to assist in safeguarding the countryside from encroachment; to preserve the setting and special character of historic towns; and to assist in urban regeneration, by encouraging the recycling of derelict and other urban land.
Green Waste	Organic waste from households, parks, gardens, wooded and landscaped areas such as tree prunings, grass clippings, leaves etc.
Greenhouse Gas	A gas in the Earth's atmosphere that traps heat and can contribute to global warming. Examples include carbon dioxide and methane.
На	Hectare (10,000m² of area, which is equivalent to 2.47 acres).
Habitat Directive Assessment	This is a requirement of the European Habitats Directive. Its purpose is to assess the predicted impacts of plans and projects on internationally designated sites and nature conservation sites.

Term/Acronym	Definition
Hazardous Waste	Waste that has potentially damaging properties which may make it harmful to human health or the environment. It includes materials such as asbestos, fluorescent light tubes and lead-acid batteries. The European Commission has issued a Directive on the controlled management of hazardous waste; wastes are defined as hazardous on the basis of a list created under that Directive.
Heritage Asset	A building, monument, site, place, area or landscape identified as having a degree of significance meriting consideration in planning decisions, because of its heritage interest. Heritage asset includes designated heritage assets and assets identified by the local planning authority (including local listing).
Household Waste	Waste from homes or other specified premises, including waste taken to household waste recycling centres.
Household Waste Recycling Centre (HWRC)	Facilities to which the public can bring household waste, such as bottles, textiles, cans, paper, green waste and bulky household items/waste for free disposal. Otherwise known as Reuse & Recycling Centres or Civic Amenity Sites.
Incineration	The burning of waste at high temperatures in the presence of sufficient air to achieve complete combustion, either to reduce its volume (in the case of municipal solid waste) or its toxicity (such as for organic solvents). Municipal solid waste incinerators can recover power and/or heat. Incinerators are often referred to as EfW (energy from waste) plants.
Industrial Business Park (IBP)	Strategic employment location designed to accommodate general industrial, light industrial and research and development uses that require a higher quality environment and less heavy goods access than a Preferred Industrial Location.
Inert Waste	Waste that does not decompose or otherwise change.
In-vessel Composting (IVC)	Process to produce compost from green waste combined with food waste. It is a controlled process and is capable of treating both food and green waste by achieving the required composting temperatures. It is also known as enclosed composting.
Joint Municipal Waste Management Strategy (JMWMS)	The development of a Municipal Waste Management Strategy is a dynamic process and results in a clear framework for the management of municipal waste, and waste from other sectors as appropriate. It sets out how authorities intend to optimise current service provision as well as providing a basis for any new systems or infrastructure that may be needed. The Strategy acts as an up to date, regularly reviewed, route-map for further investment in management of MSW generated in the Plan Area.
Kerbside Collection	Any regular collection of waste/recyclables from premises, including collections from commercial or industrial premises as well as from households.
ktpa	Kilo-tonnes per annum (a kilo-tonne is 1,000 tonnes).

Term/Acronym	Definition
Landfill	The disposal of waste onto and into land, in such a way that pollution or harm to the environment is prevented and, through restoration, to provide land which may be used for another purpose.
Local Development Document (LDD)	Local Development Documents are statutory documents prepared under the Planning and Compulsory Purchase Act 2004, which set out the spatial planning strategy and policies for an area. They have the weight of development plan and are subject to community involvement, public consultation and independent examination.
Local Development Framework (LDF)	LDFs are now referred to as Local Plans. Formerly a portfolio of local development documents that provides the framework for delivering the spatial planning strategy and policies for an area.
Local Development Scheme (LDS)	A document setting out the local planning authority's intentions for its Local Development Framework; in particular, the Local Development Documents it intends to produce and the timetable for their production and review.
Local Plan	A Local Development Document (formerly known as a Core Strategy) which provides a written statement of the policies for delivering the spatial strategy and vision for a borough, supported by a reasoned justification.
London Plan (2011)	This is the Spatial Development Strategy for London. This document was produced by the Mayor of London to provide a strategic framework for the Boroughs' Local Plans. It was first published in February 2004 and alterations have since been published in September 2006, September 2007, February 2008 and July 2011. It has the status of a development plan under the Planning & Compulsory Purchase Act 2004.
London Plan (2011) Apportionment	A given proportion of London's total MSW and C&I waste (expressed in tonnes) allocated to each individual borough for which the borough must identify sufficient sites for managing and processing waste within their Local Plans.
Materials Recycling Facility or Materials Recovery Facility (MRF)	A sorting 'factory' where mixed recyclables are separated into individual materials prior to despatch to reprocessors who prepare the materials for manufacturing into new recycled products or use as a fuel.
Mechanical Biological Treatment (MBT)	A combination of mechanical separation techniques and biological treatment – either aerobic or anaerobic, or a combination of the two, which are designed to recover value from and/or treat fractions of waste to reduce its degradability and amount.
Mechanical Heat Treatment (MHT)	A combination of mechanical and heating techniques which are designed to sterilise, stabilise and treat waste and recover value from it.

Term/Acronym	Definition
Metropolitan Open Land	Metropolitan Open Land is afforded the same level of protection as the Green Belt. Designation is intended to protect areas of landscape, recreation, nature conservation and scientific interest within London which are strategically important.
Municipal Solid Waste (MSW)	Any waste collected by or on behalf of a local authority. For most local authorities the vast majority of this waste is from the households of their residents. Some is from local businesses and other organisations such as schools and the local authority's own waste.
National Planning Policy for Waste	Policy document produced by central government relating to planning for sustainable waste management that sets out a number of key concepts which should be considered and statutory requirements of local and regional planning policy documents. First published in October 2014.
Net self- sufficiency	Situation where there a balance between incoming and outgoing waste such that the Plan area deals with an equivalent amount of waste to that produced within its area.
Old Oak and Park Royal Development Corporation (OPDC)	OPDC is a functional Body of the Greater London Authority. The 2011 Localism Act provided power to the Mayor to set up Mayoral Development Corporations (MDCs) and the OPDC is the second MDC in London. OPDC was established on 1 st April 2015 and is the local planning authority for the area that it covers, taking on responsibility for the preparation of planning policy, Community Infrastructure Levy (CIL) charging and setting and the determination of planning applications.
Planning Policy Statement 10 (PPS10)	Precursor to National Planning Policy for Waste, a policy document produced by central government relating to 'Planning for Sustainable Waste Management' which sets out a number of key concepts which should be considered and statutory requirements of local and regional planning policy documents.
Preferred Industrial Location (PIL)	Strategic employment site normally suitable for general industrial, light industrial and warehousing uses.
Policies Map	Formerly known as the 'Proposals Map', a map showing the location of the sites identified in the Plan
Pyrolysis	The heating of waste in a closed environment, in the absence of oxygen, to produce a fuel and char.
Railhead	This is a terminus of a railway line that interfaces with another transport mode e.g. road network.
RAMSAR	Sites which are wetlands of international importance designated under the Ramsar Convention.

Term/Acronym	Definition
Recovery	The process of extracting value from waste materials, including recycling, composting and energy recovery. For waste sent to Energy from Waste plants to qualify as recovery they should meet the R1 formula specified in the revised Waste Framework Directive.
Recycling	Recovering re-usable materials from waste for manufacturing into new products.
Refuse Derived Fuel (RDF)	Material produced from waste that has undergone processing that is suitable for use as a fuel. Processing can include separation of recyclables and non-combustible materials, shredding, size reduction, and pelletising. Similar to solid recovered fuel but more generic.
Residual waste	Residual waste refers to the material that remains that cannot practicably be recycled, re-used, or composted any further.
Re-use	The re-use of materials in their original form, without any processing other than cleaning and/or small repairs.
Re-use and Recycling Centre (RRC)	Facilities to which the public can bring household waste, such as bottles, textiles, cans, paper, green waste and bulky household items/waste for free disposal.
Scoping	The process of deciding the scope and level of detail of the strategic environmental assessment (SEA) or environmental impact assessment (EIA) which might be required to support a planning application.
Section 106 Agreement	A legal agreement between the planning authority (borough) and the developer, linked to a planning permission, which requires the developer to carry out works to offset the potential impacts of their development or to benefit the local community.
Site Development Policies	A set of criteria-based policies in accordance with the Local Plan against which planning applications for the development and use of land and buildings will be considered. To set out all qualifying site allocations other than those contained in Area Action Plans.
Site of Special Scientific Interest (SSSI)	A statutory designation that gives legal protection to specifically defined areas which have ecological or geological value.
Site Waste Management Plan (SWMP)	A detailed plan setting out how waste will be managed during a construction project.
Solid Recovered Fuel (SRF)	These are fuels prepared from non-hazardous waste to be used for energy recovery that meet a specified quality specification. (May also be known under more generic name 'Refuse Derived Fuels' or RDF)

Term/Acronym	Definition
Sound (Soundness)	According to the NPPF, for a plan to be "sound" it should be positive, justified, effective and consistent with national policy. "Justified" means that the document must be founded on a robust and credible evidence base and must be the most appropriate strategy when considered against the reasonable alternatives. "Effective" means that the document must be deliverable, flexible, and able to be monitored (see para. 1.6.4).
Spatial Planning	Spatial Planning goes beyond traditional land use planning to bring together and integrate policies for the development and use of land with other policies and programmes which influence the nature of places and how they function.
Special Protection Areas (SPA)	An SSSI which is considered to be of international importance designated under the EC Directive on the Conservation of Wild Birds.
Statement of Community Involvement (SCI)	A statement of a local authority's policy for involving the community in preparing and revising local development documents and for consulting on planning applications.
Strategic Employment Locations (SELs)	These comprise Preferred Industrial Locations, Industrial Business Parks and Science Parks and exist to ensure that London provides sufficient quality sites, in appropriate locations, to meet the needs of the general business, industrial and warehousing sectors.
Strategic Environmental Assessment (SEA)	A process of incorporating environmental considerations into policies, plans and programmes. It is sometimes referred to as a Strategic Environmental Impact Assessment and is a legally enforced assessment procedure required by European Directive 2001/42/EC.
Sub-Regions	Sub-regions are the primary geographical features for implementing strategic policy at the sub-regional level.
Sustainable Waste Management	Using material resources efficiently to cut down on the amount of waste we produce and, where waste is generated, dealing with it in a way that actively contributes to economic, social and environmental goals of sustainable development.
Sustainability Appraisal (SA)	A formal process and statutory requirement which analyses and evaluates the environmental, social and economic impacts of a plan or programme. May be conducted with SEA.
Sustainability Appraisal Commentary	A commentary report that raises sustainability issues relating to the Issues and Options report.
Syngas	Syngas is short for 'synthesis gas' which is a mixture of carbon monoxide and hydrogen produced industrially, from the treatment of waste.

Term/Acronym	Definition
Transport for London (TfL)	Body responsible for London's transport system. The primary role of TfL, which is a functional body of the Greater London Authority, is to implement the Mayor of London's Transport Strategy and manage transport services across London.
Thermal Treatment	Treatment of waste using heat e.g. incineration, pyrolysis, gasification, etc.
tpa	Tonnes per annum.
Unitary Development Plan (UDP)	A type of development plan introduced in 1986, which was replaced by Local Development Frameworks, which in turn have been replaced by Local Plans.
Waste Arisings	The amount of waste generated in a given locality over a given period of time.
Waste Collection Authority (WCA)	Organisation responsible for collection of household wastes e.g. your local council.
Waste Local Plan (WLP)	Planning document which provides a basis for the provision of waste management infrastructure in a sub-region e.g. the West London Waste Plan').
Waste Disposal Authority (WDA)	Organisation responsible for disposing of municipal waste. For West London this is the West London Waste Authority (WLWA).
Waste Hierarchy	An order of waste management methods, enshrined in European and UK legislation, based on their predicted sustainability. The hierarchy is summarised as "prevention, preparing for re-use, recycle/compost, other recovery, dispose".
Waste Management Capacity	The amount of waste currently able to be managed (recycled, composted or recovered) by waste management facilities within a given area.
Waste Management Licence (WML)	Licence required by in most cases where proposes to deposit, recover or dispose of most waste. These are now known as an Environmental Permit.
Waste Minimisation	Reducing the quantity of waste that is produced. This is at the top of the Waste Hierarchy.
Waste Planning Authority (WPA)	Local authority responsible for waste planning. In West London each of the six Boroughs and OPDC are the Waste Planning Authority for their respective areas.
Waste Transfer Station	A facility where waste is delivered for bulking prior to transfer to another place e.g. landfill. Some sorting may take place there too.
West London Waste Authority (WLWA)	West London's statutory waste disposal authority. The WLWA's main function is to arrange the disposal of waste collected by its six constituent Boroughs.
West London Waste Plan (WLWP)	The Waste Local Development Document being produced for West London (see 'Waste Local Plan').

9 Appendices

Appendix 1: Sustainability Objectives

Appendix 2: Existing Waste Sites in West London

Appendix 3: Supporting Assessments

Appendix 4: General Waste Treatment Facility descriptions

Appendix 5: Borough waste arisings and apportionments

Appendix 6: Descriptions of Allocated Sites

Appendix 7: Relationship between WLWP Plan policies and previously adopted policies in Boroughs' DPDs

Appendix 1 – Sustainability Objectives

No	Objectives
1	To create conditions to improve health and well being of the community
2	To improve health and safety of workers
3	To reduce waste related crime
4	To actively challenge discrimination in a consistent and comprehensive way and ensure equal access to waste management services
5	To promote social inclusion and ensure that waste management sites do not have a disproportionate effect on communities
6	To protect, manage and, where possible, improve local environmental quality (noise, air quality, light, vermin etc.)
7	To ensure active voluntary and community engagement in decision making for waste planning
8	To provide opportunities for waste education and awareness raising
9	To reduce the need to travel and improve choice and use of more sustainable transport modes
10	To minimise the impacts of waste related transport by promoting sustainable transport including rail and water freight transport options
11	To protect and, where possible, enhance biodiversity
12	To protect and improve surface and groundwater quality
13	To reduce the risk and impacts of flooding
14	To use derelict, vacant or previously developed land and buildings
15	To prevent air pollution or limit it to levels that do not damage natural systems (including human health)
16	To encourage energy efficiency, maximise use of renewable energy sources and minimise greenhouse gas emissions
17	To mitigate the impacts of climate change
18	To protect maintain and enhance the quality, integrity and distinctiveness of West London's open space/green infrastructure, landscape and townscape including its historic environment and cultural assets
19	To minimise the production of waste and increase reuse, recycling, composting and recovery rates
20	To improve utilisation of waste related resources
21	To minimise the impacts of hazardous waste
22	To actively promote clean technologies, particularly potential growth sectors of the economy
23	To ensure that West London uses natural resources more efficiently and sustainably in particular land, mineral aggregates and water
24	To promote sustainable design and construction techniques for both new and existing waste management facilities
25	To maximise economic opportunities and benefits for development of waste management facilities
26	To ensure that inward investment projects are environmentally, socially and economically sustainable
27	To maximise opportunities for the local workforce

Appendix 2 – Existing Waste Sites in West London

Operator Name	Facility Name	Site Activity	Borough	Counted Against Apportionment ?
Ace Waste Haulage Ltd	Neasden Goods Yard	CDE Waste Processing/ Transfer	Brent	
G. Pauncefort	Steele Road, London	CDE Waste Processing/ Transfer	Brent	
X - Bert Haulage Ltd	Neasden Goods Yard	CDE Waste Processing/ Transfer	Brent	
X- Bert Haulage Ltd (Glynn Skips)	Fifth Way, Wembley	CDE Waste Processing/ Transfer	Brent	
Biffa Waste Services Ltd	Wembley Transfer Station & Recycling Facility	MSW&C&I Waste Processing/ Transfer	Brent	✓
Seneca Environmental Solutions Ltd	Hannah Close, Neasden	MSW&C&I Waste Processing/ Transfer plus biomass CHP	Brent	√
Veolia	Veolia Transfer Station, Marsh Road	MSW&C&I Waste Processing/ Transfer	Brent	✓
West London Waste Authority	Twyford Waste Transfer Station	MSW&C&I Waste Processing/ Transfer	Brent (within OPDC area)	√
Metal & Waste Recycling Ltd	Mitre Works, Neasden Goods Yard	Metal Recycling & Vehicle Depollution	Brent	✓
Brent Oil Contractors Ltd	Fourth Way Waste Transfer Facility	Oil Reclamation Facility	Brent	✓
Wembley Car Breakers	Edwards Yard Mount Pleasant	Vehicle Depollution	Brent	✓
Bridgemarts Ltd (Gowing & Pursey)	100 Twyford Abbey Road	CDE Waste Processing	Brent	
London Borough Of Ealing Council	Acton Waste & Recycling Centre	Civic Amenity Site	Ealing	✓
London Borough of Ealing	Greenford Reuse & Recycling Site,	Civic Amenity Site	Ealing	✓
O C S Group U K Ltd	Unit 2 & Yard, Sovereign Park, Park Royal Site	Clinical Waste Transfer	Ealing	✓
Yeoman Aggregates Ltd	Stone Terminal, Acton	CDE Waste Processing	Ealing	
Quattro (UK) Ltd	Victoria Road, Park Royal	CDE Waste Processing/ Transfer	Ealing (within OPDC area)	

Operator Name	Facility Name	Site Activity	Borough	Counted Against Apportionment ?
Bridgemart Ltd (Gowing & Pursey)	Atlas Wharf	CDE Waste Processing/ Transfer	Ealing (within OPDC area)	
Bridgemart Ltd (Gowing & Pursey)	Horn Lane Waste Transfer Station	CDE Waste Processing/ Transfer	Ealing	
Iver Recycling (U K) Ltd	British Rail Goods Yard, Greenford	CDE-Processing/ Transfer	Ealing	~
D B Schencker Rail (UK) Ltd	Willesden Freight Terminal	Waste Transfer	Ealing (within OPDC area)	
Environmental Tyre Disposals Ltd	Chase Road, Park Royal	C&I Waste Processing	Ealing (within OPDC area)	✓
London Borough Of Richmond	Greenford Depot, Greenford Road,	MSW&C&I Waste Processing/ Transfer	Ealing	✓
London Auto Parts Ltd	Alperton Lane, Wembley	Metal Recycling	Ealing	√
London Borough of Harrow	Forward Drive C A Site, Harrow	Civic Amenity Site	Harrow	✓
Metronet Rail B C V Ltd	Ruislip Underground Depot	CDE Waste Transfer	Harrow	
Paxton Recycling	Barratt Way, Wealdstone	MSW&C&I Waste Processing/ Transfer	Harrow	~
R J Gower & G G Gower	Roxeth Green Avenue, South Harrow	Metal Recycling	Harrow	~
Harrow Breakers	Pinner View, Harrow	Vehicle Depollution	Harrow	✓
Powerday Plc	Yiewsley Rail Sidings, Temporary H W R C	Civic Amenity Site	Hillingdon	
SRCL Ltd	Hillingdon Hospital	Clinical Waste Incinerator	Hillingdon	✓
Personnel Hygiene Services Ltd	Pump Lane Ind. Estate, Hayes	Clinical Waste Transfer	Hillingdon	√
Country Compost Ltd	Crows Nest Farm, Harefield	Composting	Hillingdon	✓
West London Composting Ltd	High View Farm, Harefield	Composting	Hillingdon	√
West London Composting Ltd	Pylon Farm, Harefield	Composting	Hillingdon	√
A & A Recycling Ltd	Wallingford Road, Uxbridge	CDE Waste Processing/ Transfer	Hillingdon	
Bridgemart Ltd (Gowing & Pursey)	Civic Way, Waste Transfer Station	CDE Waste Processing/ Transfer	Hillingdon	

Operator Name	Facility Name	Site Activity	Borough	Counted Against Apportionment ?
Envirowayste (London) Ltd	Trout Lane Depot, West Drayton	CDE Waste Processing/ Transfer	Hillingdon	
Heathrow Airport Ltd	Cranford Lane T S, Heathrow	CDE Waste Processing/ Transfer	Hillingdon	
P G Allen	Allens Yard, Hayes	CDE Waste Processing/ Transfer	Hillingdon	
Uxbridge Skip Hire Ltd	Harvil Road, Harefield	CDE Waste Processing/ Transfer	Hillingdon	
F M Conway Ltd	Bulls Bridge, Yeading Brook, Hayes	CDE Waste Treatment Plus gulley emptying processing	Hillingdon	✓ (gulley emptying only counts as MSW)
Iver Recycling (UK) Ltd.	Holloway Lane Materials Recycling Facility	MSW/ C&I Waste Processing/ Transfer	Hillingdon	√
L J Grundon & Sons Ltd	High View Farm, Harefield	CDE Waste Processing/ Transfer	Hillingdon	
Hep Oils	Waybeards Farm, Harefield	Oil Reclamation Facility	Hillingdon	√
Kershire Ltd	Station Goods Yard, West Ruislip	MSW&C&I Waste Processing/ Transfer	Hillingdon	✓
London Borough Of Hillingdon	New Years Green Lane Civic Amenity Site	Civic Amenity Site	Hillingdon	√
SITA UK Ltd	Victoria Road Waste Transfer Station, South Ruislip	MSW&C&I Waste Transfer	Hillingdon	
Balfour Beatty Rail Projects Ltd	Ruislip Depot Hazardous Waste Containment Bay	Hazardous Waste Transfer	Hillingdon	
Powerbuild Ltd	Downes Barns Farm Golf Course, Northolt	Land Recovery	Hillingdon	
B F A Recycling Ltd	New Years Green Lane, Harefield	Metal Recycling	Hillingdon	✓
SITA Wastecare Ltd	Rigby Lane Waste Transfer Station	Metal Recycling	Hillingdon	Inactive
Johal Mya Waste Management Ltd	Wallingford Road Recycling Facility	MSW&C&I Waste Processing/ Transfer	Hillingdon	√
Car Spares of West Drayton Ltd	Riverside Cottages, West Drayton	Vehicle Depollution	Hillingdon	√
London Borough of Hounslow Council	Space Waye Civic Amenity Site	Civic Amenity Site	Hounslow	✓
Heathrow Airport Ltd	Heathrow Airport Camp 4	Composting	Hounslow	✓
London Borough of Hounslow	Bridge Road Depot, Pears Road	CDE Waste Transfer	Hounslow	

Operator Name	Facility Name	Site Activity	Borough	Counted Against Apportionment ?
Council				
Fowles Crushed Concrete Ltd	Bedfont Trading Estate, Feltham	CDE Waste Treatment	Hounslow	
Day Group Ltd	Brentford Aggregate Materials Recycling Facility	CDE Waste, MSW & C&I Processing	Hounslow	√(MSW/C&I only)
Ron Smith (Recycling) Ltd	St Albans Farm Recycling Facility, Feltham	CDE Waste Processing/ Metal Recycling	Hounslow	√(Metal only)
Rentokil Initial Services Ltd	Brentford Service Centre, West Cross Ind Park	Clinical Waste Transfer	Hounslow	√
Veolia E S Cleanaway (UK) Ltd	Bedfont Way, Feltham	General Waste Transfer	Hounslow	Inactive
SITA UK Ltd	Transport Avenue Transfer Station, Brentford	MSW & C&I Waste Transfer & Civic Amenity Site	Hounslow	✓(CA only)
Hounslow Homes Ltd	Ashmead Road Depot	Hazardous waste transfer	Hounslow	
Mayer Parry Recycling Ltd	Transport Avenue, Brentford	Metal Recycling	Hounslow	√
Thames Water Utilities Ltd	Mogden Sewage Treatment Works, Isleworth	Sewage Treatment	Hounslow	
Goldstar Commercials	North Feltham Trading Est., Feltham	Vehicle Depollution	Hounslow	√
Whitton Salvage	Kneller Road, Whitton	Vehicle Depollution	Hounslow	✓
London Borough Of Richmond	Townmead Civic Amenity Site, Kew	Civic Amenity Site	Richmond	✓
The Royal Botanic Gardens	The Royal Botanic Gardens, Kew	Composting	Richmond	√
London Borough of Richmond	Twickenham Depot	CDE Waste Transfer	Richmond	
Oakland Golf & Leisure Ltd	Richmond Park Golf Club	Land Recovery	Richmond	
Sharpes Recycle Oil Ltd	Arlington Oil Reclamation Facility, Twickenham	Oil Reclamation Facility	Richmond	√

Appendix 3 - Supporting Assessments

Strategic Flood Risk Assessment

The Strategic Flood Risk Assessment (SFRA) was undertaken to ensure that flood risk is considered as part of the spatial planning process. As required by the National Planning Policy Framework, 2012, we have used the findings of the Strategic Flood Risk Assessment on regional and local flood risk issues in the assessment of sites suitable for waste management.

Equalities Impact Assessment

The Equalities Impact Assessment (EqIA) was undertaken to ensure that the West London Waste Plan does not discriminate against specific target groups. The Equalities Impact Assessment of the Issues and Options stage identified the options that may have a negative impact on certain target groups. Since the development of the Plan's policies, a further assessment has been undertaken and suggested mitigation has been incorporated into the Plan and Sustainability Appraisal Report. We have taken this into account when developing the Plan to ensure that no target group experiences a high level negative impact from the West London Waste Plan. The EqIA was published alongside the Proposed Submission Version of the Plan.

Habitats Regulations Assessment

The Habitats Regulations Assessment relates to Natura 2000 sites designated under the European Habitats and Birds Directive 42.

In October 2009 a screening exercise was carried out to determine the need for a Habitat Directive Assessment of the potential impacts of the West London Waste Plan's Issues and Options upon any European designated site located within 10 km of the six West London Boroughs. The report concluded that some of the Issues and Options had the potential to impact the Natura 2000 sites identified, and that an Appropriate Assessment and ascertainment of the effect on site integrity was required. A further screening exercise was undertaken to determine whether any of the recently developed policies are likely to trigger the need for a full Habitats Directive Assessment of the Plan, in compliance with the EC Habitats Directive.

The Plan policies have now been updated to incorporate the recommendations from the Habitats Regulations Assessment Screening. The Screening Report therefore concludes that the Plan is unlikely to have an adverse effect on the qualifying features of any Natura 2000 sites and therefore no further work is required.

The Strategic Flood Risk Assessment, Equalities Impact Assessment and Habitats Directive Screening Assessment can be found at http://www.wlwp.net/.

⁴² European Directive 992/43/EC on the conservation of natural habitats and of wild fauna and flora and European Directive 79/409/EEC on the conservation of wild birds

Appendix 4: General Waste Treatment Facility Description

Facility type	General Description	General Appearance
Anaerobic Digestion	Anaerobic Digestion is only suitable for organic wastes such as food and garden waste. The waste is enclosed in tanks without oxygen and digested to produce a biogas which can be used as a fuel. A sludge is also produced which can be composted and used on land.	Large industrial tanks and warehouse-type buildings.
Composting	Composting facilities are generally enclosed in special units to minimise odours. Enclosed composting units can compost food and garden waste collected from homes and businesses.	Generally housed inside warehouse type buildings.
Gasification/ Pyrolysis/Autoclave	Advanced thermal treatment technologies are methods of breaking down waste using heat, to produce heat and power. Gasification uses a little oxygen to break the waste down whereas pyrolysis does not use any oxygen. Such methods give more control over the process and reduce emissions. Autoclaving involves 'cooking' the waste with steam to separate materials to produce recyclables and fuel.	Industrial type buildings, normally with a low chimney.
Materials Recovery Facility (MRF)	A facility that sorts recyclable material collected from households or businesses into separate materials. The materials are then sent for reprocessing into useful materials or products.	Consists of mechanical sorting equipment and conveyor belts. Normally housed inside a warehouse type building.
Mechanical Biological Treatment (MBT)	MBT is generally used to treat residual waste biologically and mechanically. This separates the materials suitable for recycling from an organic fraction which may be used as a fuel or can be composted.	Generally housed inside warehouse type buildings.
Recycling and Reuse Centre (RRC)	Site for the public to take recyclable and general waste to. The sites normally consist of skips and containers for a wide range of different materials, encouraging recycling.	Open facilities with accessible waste containers.

Appendix 5: Borough Waste Arisings and Apportionments

Waste arising figures - London Plan (2011)

Borough	20	11	20	16	20	21	20	26	20	031
	MSW	C&I	MSW	C&I	MSW	C&I	MSW	C&I	MSW	C&I
Brent	136	202	143	200	149	199	156	196	161	194
Ealing	158	232	164	219	170	211	176	209	181	207
Harrow	120	143	123	139	126	136	129	134	131	133
Hillingdon	152	336	157	335	162	338	167	341	171	348
Hounslow	132	231	136	223	140	215	144	212	147	211
Richmond	100	143	103	142	105	141	107	141	109	143
Totals	798	1,287	826	1,258	852	1240	879	1,233	900	1,236

All figures are in a 1000 tonnes. MSW = Municipal Solid Waste C&I = Commercial and Industrial Waste

Waste apportionment figures – London Plan (2011)

Borough	20	11	20	16	20	21	20	26	20	031
	MSW	C&I	MSW	C&I	MSW	C&I	MSW	C&I	MSW	C&I
Brent	90	160	109	174	130	190	152	207	175	225
Ealing	114	202	138	221	165	241	193	262	221	286
Harrow	57	101	69	110	82	120	96	131	111	143
Hillingdon	96	170	116	186	139	202	162	220	186	240
Hounslow	92	165	112	179	134	195	157	213	180	232
Richmond	56	100	68	109	81	119	95	129	109	141
Totals	505	898	612	979	731	1067	855	1162	982	1267

All figures are in a 1000 tonnes. MSW = Municipal Solid Waste C&I = Commercial and Industrial Waste

Appendix 6: Descriptions of Allocated Sites

Descriptions of each site allocated in the WLWP are provided below. The descriptions bring together information collected as part of the process of selecting these sites as well as that received during stages of consultation on the Plan.

General Information

Suitable waste management technologies

It is considered that the sites would be likely able to accommodate most non-landfill waste management technologies. Environment Agency permitting rules do not allow certain activities to operate within certain distances of a sensitive receptor, which includes a dwelling or workplace, under a standard permit.

Land Contamination

Each allocated site is located on previously developed land but no investigation has been carried out to establish whether the ground itself is contaminated⁴³. Redevelopment of the sites might therefore require work to decontaminate the sites.

Setting Back from Rivers

Where a site is adjacent to a river the Environment Agency has advised that a setback of a minimum of 8 metres from the top of the bank be incorporated into any redevelopment proposals. Setting back development from watercourses and providing an undeveloped buffer zone free from built structures is important for maintaining access to the river, to allow the riparian landowner access for routine maintenance activities and for the Environment Agency to carry out Flood Defence duties. It is also important that a sufficient wildlife and riverside corridor should be maintained to minimise the potential adverse impacts to the water quality and riverine habitats. This will provide opportunities for flood risk management in line with the Environment Agency Catchment Flood Management Plans. Opportunities for river restoration through the redevelopment of sites should also be encouraged which will also ensure compliance with requirements under the Water Framework Directive.

Air Quality Management Areas

All sites are located within Local Authority Air Quality Management Areas.

Waste Input tonnages

The input tonnages provided are taken from records provided by the Environment Agency Waste Data Interrogator for waste inputs for 2011. This information is only supplied for sites that hold an environmental permit and received waste during the course of that year.

⁴³ In all cases, in light of current and previous uses it is possible that the sites might be classified as 'contaminated land' under the Environment Act 1995

Site Name	Twyford Waste	Transfer Station	on		
Site Ref. No.	352				
Locational Information					
Borough	Brent (Site falls within OPDC area)	Site Area (hectares)	1.24		
Easting	TQ 19380	Northing	83461		
Site Address	Twyford Waste & Recy	cling Centre, Abbey R	Road, Brent, NW10 7TJ		
Site Location	The site is located in a	predominantly industr	rial area.		
Neighbouring Uses (within 250 metres)	The Paddington Branch of the Grand Union Canal, which is a navigable waterway, follows the south western boundary of the site divided by a 22 metre wide strip of land owned by the adjacent landowner. There are other industrial properties at varying distances to the north, east, south and west. The nearest residential properties are located 150m to the west of the site boundary beyond the industrial estates.				
Planning Status	The site benefits from a Certificate of Lawfulness for use as a waste transfer station (CLUD 92/1830).				
Allocation in Borough Local Plan	No				
Current Use	Waste Transfer Station (for trade waste, processing site for waste wood from WLWA) and Household Waste Site.				
Current Vehicle Movements	HGVs (including articu vehicles currently deliv articulated lorries and	er waste to the site. W	, ,		

Current Waste Inputs	Input tonnage counted as 22,714 tpa in existing capacity.
	Site once operated as a transfer station with an approximate throughput of 125,000tpa.
	Maximum current capacity is estimated to be 85-90,000tpa.
Nominal potential throughput (tpa) (based on 65,000 per hectare)	57,886 tpa (after deduction of existing capacity contribution)
Environmental Considerat	tions
Access/Highway	The site has a dedicated 100m access onto Abbey Road near to the junction of the A406 North Circular Road.
	The Grand Union Canal follows the south western boundary of the site divided from the site by a 22 metre wide strip of land owned by the adjacent landowner.
Archaeology/Historic Interest	Site contains no known archaeological sites.
CCHP Potential	The site is adjacent to other industrial areas which may be able to utilise heat and power generated although no anchor load has been identified.
Ecology/HRA	The site is greater than 1km from any internationally/nationally designated site.
Flood Risk/Water Protection	The Grand Union Canal follows the south western boundary of the site.
Green Belt	The site is not in or near Green Belt
Landscape/Visual Impact	The site is on a number of levels. Existing buildings on the site are no more than 10 metres high at the lower level. There is a 10m high structure on the highest part of the site.
	Views of the site from the north - across the north circular or Abbey Road are obscured by the old landfill mound.
	Views of the site from the south are obscured by large warehouse buildings on the adjacent site.
	Views of the site from the west are across the Grand Union Canal and from the residential area would be across an industrial area with chimney stacks.

Public Rights of Way	There are no PRoW crossing or immediately adjacent to the site. The Grand Union Canal Walk runs along the opposite side of the Grand Union Canal with views into the site.
Key Development Criteria	
Flood Risk	The site is greater than 1ha and so a flood risk assessment that focuses on the management of surface water run-off will be required.
Neighbouring Land Uses	Proposals should carefully consider existing and proposed neighbouring land uses and ensure that any development will not result in any significant adverse impact on these uses. In particular, such impacts will include those which might arise from the construction and operation of the site and the movement of vehicles associated with any proposal.

Site Name	Veolia/Brent Tra	nsfer Station, I	Marsh Road		
Site Ref. No.	1261				
Locational Information	i				
Borough	Brent	Site Area (hectares)	2.71		
Easting	TQ 17784	Northing	83085		
Site address	Veolia Waste Transfer S	tation, Marsh Road, V	vembley, HA0 1ES		
Site Location	This site is located in the the River Brent, a railway waste facility.	•	rial Estate and borders a scrap yard and another		
Neighbouring Uses (within 250 metres)	There is housing 170 metres to the north west of the site across Alperton Lane and 130 metres to the south. There are sports fields on the other side of Alperton Lane. A railway line runs past the southern corner of the site. The site is above the River Brent which runs adjacent to the south eastern boundary. There are industrial areas immediately to the west and east of the site.				
Planning Status	94/1413 Erection of single of the site as a waste tra	-	n connection with the use		
Allocation in Borough Local Plan	Site is a designated site in the 'saved' Brent UDP as a 'Waste Management Manufacturing Area'.				
Current Use	Permitted Waste Transfer Station plus Vehicle Depot for Veolia refuse vehicle fleet serving Westminster & Camden collection contracts and salt store serving Westminster, Camden and Brent. There are existing, large waste transfer station buildings on site, and open hard stand areas for storage and vehicle depot facilities. Existing building heights are approximately 10-18 metres.				
Current Vehicle Movements	Waste is delivered to the articulated HGVs.	site in refuse vehicles	s and removed in		

0	
Current Waste Inputs	Input tonnage 82,691 tpa counted in existing capacity.
Nominal potential throughput (tpa) (based on 65,000 per hectare)	93,459 tpa (after deduction of existing capacity contribution)
Environmental Consid	erations
Access/Highway	The site is close to strategic roads A4005, A40 and A406. The site is currently accessed from the A4005 from Alperton Lane and then along Marsh Road which runs through an industrial estate including another waste transfer station. The site has in the past been accessed directly from Alperton Lane. The River Brent runs along the southern boundary of the site, being a small tributary running from Brent Reservoir to the River Thames at Brentford.
	Dioi Mora.
Archaeology/Historic Interest	No internationally or nationally designated site present. There is potential for palaeo – environmental remains alongside the River Brent.
CCHP Potential	The site is adjacent to other industrial areas which may be able to utilise heat and power generated.
Ecology/HRA	Site is within 250m of a SINC designated in the Ealing Local Plan which is of Grade 1 Borough Importance. It forms part of the much larger 'Brent River Park: Hanger Lane to Greenford Line' SINC (site 15/EaBI14A).
Flood Risk/Water Protection	Southern boundary is adjacent to the River Brent
Green Belt	The site is not in or near Green Belt
Landscape/Visual Impact	The site is level with the surrounding area. Existing buildings on the site are between 10 and 18 metres high which is in keeping with heights of buildings on adjacent land.
	Distant views from the north would be across the open Alperton Sports Ground.
	Views from the east would be from Marsh Lane and would be obscured by light industrial units.
	Views from the south would be from low and high rise office space with

	views from the residential area obscured by the railway embankment.
Public Rights of	The pedestrian pavement of Alperton Lane runs adjacent to the site's
Way	northern boundary.
Key Development Crit	eria
Archaeology	Proposals should be supported by a desk-based assessment unless
	agreed with English Heritage.
Flood Risk/Water	The site is greater than 1ha and so a flood risk assessment that
Protection	focuses on the management of surface water run-off will be required. The Environment Agency advises a setback of a minimum of 8 metres
	from the top of the bank of the River Brent must be incorporated into
	re-development proposals. The site boundary is itself over 8 metres
	from the bank.
Visual amenity	Careful attention would be needed to avoid adverse impact on sensitive
	receptors including the sports fields to the north of the site.
Access	Any redevelopment would need to pay particular attention to impacts
	on Marsh Lane which can be constricted due to vehicles parking on this highway.

Site Name	Greenford Reuse & Recycling Site & Greenford Depot, Greenford Road			
Site Ref. No.	309 & 310			
Locational Information				
Borough	Ealing	Site Area (hectares)	1.78	
Easting	TQ 14334	Northing	81848	
Site Address	Greenford Road Reuse and Recycling Centre & Greenford Depot, Greenford Road, Middlesex, UB6 9AP			
Site Location	The site is adjacer	nt to the Greenford Bus	Depot and near to Brent	
Neighbouring Uses (within 250 metres)	There is a bus depot adjacent to the northern boundary of the site. The River Brent runs along the south-eastern boundary. Beyond the river is Brent River Park Metropolitan Open Land (MOL). There are residential properties to the west (separated from the site by a large bus maintenance garage) and also a school to the north of site.			
Planning Status Site Identified in	Consent granted in 1973 for waste use. More recent consents have however been granted. These include: P/2000/4510 (completed 2004) - The erection of a building for paper and leather storage and two additional bays for storage of paper and glass for recycling. P/2005/2560 (completed 2006) - The installation of a new organic waste recycling facility enclosure. Redevelopment of Greenford Depot is covered by policy 4.3 of Ealing			
Borough Local Plan?	Development (Core) Strategy.			
Current Use	Part of the site is a raised split level household waste recycling centre, located in the north-eastern corner. The recycling centre includes a three-sided covered tipping and bulking area (10 metres high from site level 15 metres from ground level) and the remainder of the site is open. Commercial waste may also be tipped at the re-use and recycling centre.			

	The adjacent depot site incorporates various Ealing Council services including the Ealing Council highways services, street cleansing, grounds maintenance and refuse vehicle depot. The majority of the allocated depot site is used for open storage of refuse vehicles. There are two waste/recycling bulking areas: a small open one and a larger enclosed area. Baling of recyclable materials takes place on the depot site. Building heights range from approx. 3-8 metres.
Current Vehicle Movements	At peak periods approximately 600 vehicles deliver waste to the re-use and recycling centre which can cause vehicles to queue back to, and onto, the main highway. Approximately 30% of the waste deliveries is from commercial sources including transit vans and small lorries. These movements are additional to those associated with the depot including the waste use.
Current Waste Inputs	The re-use and recycling and recycling centre handles approximately 15,000 tonnes of waste per annum. The depot receives source segregated and comingled recyclables from recycling rounds. In total approximately 30,000 tonnes per annum of food waste and bulky waste is also brought into the depot. Combined input tonnage 35,610 tpa is counted in existing capacity.
Nominal potential throughput (tpa) (based on 65,000 per hectare)	80,285 tpa (after deduction of existing capacity contribution)
Environmental Consid	erations
Access/Highway	The nearest strategic road (A40) is over a mile away to the north with access via Greenford Road (a busy thoroughfare). The Depot and Reuse and Recycling Centre have separate entrances onto the shared access road which are adjacent to each other. The access onto the highway is shared with the bus depot to the north of the site. The entrances are lower than the main highway.
Archaeology	The site is located within the Brent River Valley Archaeological Interest Area as defined in Ealing Local Plan with some potential for palaeo-environmental remains but largely former landfill.
CCHP Potential	There are industrial areas adjacent to the site.

Ecology/HRA	The site is greater than 1km from any internationally/nationally designated site.
Flood Risk/Water Protection	Site within Flood Zone 2
Green Belt	The site is not in or near Green Belt.
Landscape/Visual Impact	There are sensitive receptors in proximity to the site in the form of residential areas and the River Brent Park. Current noise impact has been mitigated by erection of an acoustic barrier along the north eastern boundary to the rear of bays.
Public Rights of Way	A PRoW runs alongside the River Brent on the opposite bank but diverts away before it passes the main body of the depot.
Key Development Crite	eria
Archaeology	Proposals should be supported by a desk-based assessment unless agreed with English Heritage
Flood Risk/ Water Protection	A setback of a minimum of 8 metres from the top of the bank of the River Brent must be incorporated into re-development proposals. The site is greater than 1ha and so a flood risk assessment that focuses on the management of surface water run-off will be required.
Visual and amenity impact	Redevelopment of the site would need to consider views of the site from the River Brent Park in particular. Policy 7D of Ealing Development Management DPD expects a buffer strip to be provided around existing or proposed open spaces. The depth of the buffer is to be determined having regard to the particular circumstances of the site and the open space, but would typically be in the region of 5-10m (see para. E7.D.5). Policy 2.18 of the same document is also relevant as regards views to and from open space. In addition impact on residential uses including noise would need to be mitigated.
Highways	Any redevelopment should seek to mitigate the current congestion on the highway which occurs at peak times.

Site Name	Quattro Park F	Royal	
Site Ref. No.	328		
Locational Informatio	n		
Borough	Ealing (Site falls within OPDC area)	Site Area (hectares)	0.7
Easting	TQ 20931	Northing	82109
Site Address	Quattro Ltd, Park Royal, Regency Street (off Victoria Road), Park Royal NW10 6NR		
Site Location	The site is situated within the Park Royal Industrial Estate situated just off the A4000 (Victoria Road) adjacent to Old Oak Common rail sidings.		
Neighbouring Uses (within 250 metres)	The site adjoins a distribution depot to the north (this includes the handling of foodstuffs), a railway line runs along the eastern and southern boundary on an embankment and to the west is an office block and distribution warehouse. The nearest residential properties are approximately 40 metres away at Wells Road (East) with their gardens as close as 25 metres on the other side of the railway embankment.		
Planning Status	Permanent consent granted in 2001 on appeal for continued use of premises as waste transfer station (ref P/2000/0570).		
Allocation in Borough Local Plan	No		
Current Use	A construction materials distribution, concrete batching and waste bulking depot for excavation waste from utility works. There are two industrial units on site and several portacabins.		
Current Vehicle Movements	The site is currently accessed by HGVs delivering and removing materials and waste to the site plus employees' private vehicles.		
Current Waste	Input tonnage not coul	nted in existing capacity	as this is currently utilised

Inputs	for CD&E.
Nominal potential throughput (tpa) (based on 65,000 per hectare)	45,500 tpa
Environmental Consid	derations
Access/Highway	The site is accessed from the A4000 (Victoria Road.) Routing is via Victoria Road to the A40, a route carrying industrial estate traffic.
Archaeology/Historic Interest	Acton Wells was a mineral bearing spring discovered in the 17th century but which ceased to be used from the 18th century. No apparent evidence of the spring onsite. The site is less than 500m from local nature reserve Wormwood
	Scrubs.
CCHP Potential	The site is located in a predominately light industrial area which may offer opportunities for use of space heating generated at the site. In the event that redevelopment associated with HS2 goes ahead there may be opportunities to redevelop adjacent land in a manner that allows for the use of any heat and power generated at this site.
Ecology/HRA	The site is greater than 1km from any internationally/nationally designated site.
Flood Risk/Water Protection	There are no open water bodies in proximity to the site.
Green Belt	The site is not in or near Green Belt.
Landscape/Visual Impact	Existing buildings on the site are around 6 metres high. Views of the site from the north would be obscured by the distribution warehouse.
	The site currently has 8-10 metre high boundary structures on the eastern boundary which combined with the railway embankment would reduce any potential impacts on the residential properties to the east beyond the railway line.
	Views of the site from the south would be obscured by a railway embankment.
	Views of the site from the west would be obscured by the office block/warehouse on the adjacent site.

Public Rights of Way	There are no PRoW crossing or adjacent to the site.
Key Development Crit	eria
Archaeology	Applications involving groundworks should be supported by desk- based assessment, and may require evaluation trenching.
Visual amenity	Careful attention would be needed to avoid adverse impact on sensitive receptors formed by the residential area at Wells House Road (East).

Site Name	Council Depot, Forward Drive			
Site Ref. No.	222			
Locational Information				
Borough	Harrow	Site Area (hectares)	1.83 ⁴⁴	
Easting	TQ 15830	Northing	89266	
	Harrow Council Dep	oot, Forward Drive, Ha	rrow, HA3 8NT	
Site Location	The site is located directly adjacent to the Forward Drive Civic Amenity (CA) Site.			
Neighbouring Uses (within 250 metres)	A residential area of two-storey dwellings lies immediately to the north of the site. To the east there is a religious temple and a school across Kenmore Avenue. To the south is a railway line which runs on an embankment above the level of the site. Beyond the railway line are prominent industrial units.			
Planning Status	Various permissions depending on Unit No and inclusion of adjacent CA site. Secure Parking Area On Site Of Garages & Loading Platform With Fencing & Lighting EAST/477/01/LA3 Granted 09/07/2001. (Unit 1). Change Of Use: Warehouse Storage To Training Facility And Alterations Including: Fire Escape Canopy Disabled Ramps Bin Enclosure & New Pedestrian Access To Kenmore Avenue (unit 4) Granted 11/02/2005.			

⁴⁴ This represents the portion of the depot site which may be redeveloped with the CA/WTS site immediately to the west

Allocation in Borough Local Plan	Allocated for waste management and depot functions.
Current Use	The site comprises a current council works depot and base for other Harrow Council services. The site has a mixture of vehicle workshops, open hard stand areas, car parking, office blocks and other buildings varying in size and construction.
Current Vehicle Movements	The site is very busy and there is a range of HGVs entering the site as well as school buses and private vehicles. At peak periods vehicles visiting the adjacent household waste recycling site queue back to the main road which hinders access to the depot.
Current Waste Inputs	The Depot site has a registered exemption which recognises existing limited waste inputs.
	The household waste site and WTS component input tonnage of 25,780 tpa is already counted toward the apportionment so is discounted from overall capacity contribution.
Nominal potential throughput (tpa) (based on 65,000 per hectare)	124,370tpa
Environmental Conside	rations
Access/Highway	The nearest strategic road is the A409 with the routing via residential/commercial areas. Emergency access is from Kenmore Avenue.
Archaeology/Historic Interest	No internationally or nationally designated site present.
CCHP Potential	There are industrial areas adjacent to the site.
Ecology/HRA	The site is greater than 1km from any internationally/nationally designated site.
Flood Risk/Water Protection	There are no open water bodies in proximity to the site.
Green Belt	The site is not in or near Green Belt.
Landscape/Visual Impact	The site is generally well screened. Acoustic screening has been erected between the residential area in the north and the adjacent CA site. This screening does not currently extend along the northern

	boundary of the depot where normal fencing is in place.
Public Rights of Way	There are no PRoW crossing or immediately adjacent to the site.
Key Development Crite	ria
Local amenity	Development of a waste facility on site would need to result in an overall improvement to the existing levels of amenity (noise, odour and dust emissions) experienced by neighbouring uses, especially the residential area to the north of the site, through enclosing any new facility, as well as the existing civic amenity facility.
Access	Redevelopment of the site would need to take into account the cumulative congestion created by vehicles entering the depot and the adjacent household waste recycling site. Proposals would need to provide for adequate circulation arrangements within the site. There is scope for one way routing to be established on approach roads for HGVs.

Site Name	Rigby Lane Waste Transfer Station			
Site Ref. No.	331			
Locational Information				
Borough	Hillingdon	Site Area (hectares)	0.91	
Easting	TQ 082	Northing	798	
Site Address	SITA UK Ltd, 1 Rigby	Lane, Hayes, Middlese	x, UB3 1ET	
Site Location	The site is located within an established industrial estate approximately 1.3 kilometres south west of Hayes town centre, 1.3 kilometres north of the M4 Motorway and south of the Grand Union Canal.			
Neighbouring Uses (within 250 metres)	The site is surrounded immediately to the north, east and west by commercial/industrial units. To the south it adjoins an elevated section of land occupied by Crossrail and the existing railway. To the north of the site is the Grand Union Canal. The nearest residential housing is approximately 70m away beyond the railway embankment. The northern boundary of the site faces onto the main access road (Rigby Lane) to the industrial estate. Across the road is an industrial unit and beyond that a band of trees shields the Grand Union Canal from view. The surrounding building heights vary greatly between 3-35m high with a concrete batching plant circa 15m high in view from the site.			
Planning Status	Planning permission exists for waste management comprising a Waste Transfer Station and overnight parking for goods vehicles. The existing permission also consents operation of a Civic Amenity Site (CA) in the north-western corner of the site, although this has not been implemented.			
Allocated in Borough Local Plan	No			

The site currently operates as a waste management facility comprising a Waste Transfer Station (WTS). The Transfer Station building is approximately 8 metres in height. There is also an office building and weighbridge on site. The site has been operating as a waste facility for over two decades and did, until 2008, operate a dual facility including a CA site for members of the public. Current Vehicle Movements The site is accessed by HGVs and employee's private vehicles. N.B. There is no planning condition that limits the number of vehicle movements that may be used to deliver waste. Current Waste Inputs Input tonnage 25,280 tpa counted in existing capacity. Existing planning condition limiting daily inputs to 1,030 tonnes. Nominal potential throughput (tpa) (based on 65,000 per hectare) Environmental Considerations Access/Highway Vehicular access to the site is from three priority junctions that connect onto Rigby Lane at the site's north-eastern and north-western boundaries. The north-eastern boundary of the site is currently designed to accommodate vehicular traffic movements associated with the WTS whilst the north-western access combines public access to the consented (as yet unbuilt) CA alongside HGV ingress for permitted CA collections. Egress by HGVs collecting from the CA occurs from the WTS access. Archaeology/Historic Interest Lies in vicinity of significant Palaeolithic finds. Lies in vicinity of significant Palaeolithic finds. There are industrial areas adjacent to the site. Ecology/HRA The site is greater than 1km from any internationally/nationally designated site. Flood Risk/Water Protection There are no open water bodies in proximity to the site. Grand Union Canal across the road & Stockley Road Lake is to south west. Green Belt The site is not overlooked by sensitive receptors. Tall structures including concrete batching plant visible from site.			
N.B. There is no planning condition that limits the number of vehicle movements that may be used to deliver waste. Current Waste Inputs Input tonnage 25,280 tpa counted in existing capacity. Existing planning condition limiting daily inputs to 1,030 tonnes. Nominal potential throughput (tpa) (based on 65,000 per hectare) Environmental Considerations Access/Highway Vehicular access to the site is from three priority junctions that connect onto Rigby Lane at the site's north-eastern and north-western boundaries. The north-eastern boundary of the site is currently designed to accommodate vehicular traffic movements associated with the WTS whilst the north-western access combines public access to the consented (as yet unbuilt) CA alongside HGV ingress for permitted CA collections. Egress by HGVs collecting from the CA occurs from the WTS access. Archaeology/Historic Interest CCHP Potential There are industrial areas adjacent to the site. Ecology/HRA The site is greater than 1km from any internationally/nationally designated site. Flood Risk/Water Protection There are no open water bodies in proximity to the site. Grand Union Canal across the road & Stockley Road Lake is to south west. Green Belt The site is near (55m) to Green Belt north of the Grand Union Canal. Landscape/Visual The site is not overlooked by sensitive receptors. Tall structures	Current Use	comprising a Waste Transfer Station (WTS). The Transfer Station building is approximately 8 metres in height. There is also an office building and weighbridge on site. The site has been operating as a waste facility for over two decades and did, until 2008, operate a	
Existing planning condition limiting daily inputs to 1,030 tonnes. Nominal potential throughput (tpa) (based on 65,000 per hectare) Environmental Considerations Access/Highway Vehicular access to the site is from three priority junctions that connect onto Rigby Lane at the site's north-eastern and north-western boundaries. The north-eastern boundary of the site is currently designed to accommodate vehicular traffic movements associated with the WTS whilst the north-western access combines public access to the consented (as yet unbuilt) CA alongside HGV ingress for permitted CA collections. Egress by HGVs collecting from the CA occurs from the WTS access. Archaeology/Historic Interest CCHP Potential There are industrial areas adjacent to the site. Ecology/HRA The site is greater than 1km from any internationally/nationally designated site. Flood Risk/Water Protection There are no open water bodies in proximity to the site. Grand Union Canal across the road & Stockley Road Lake is to south west. Green Belt The site is near (55m) to Green Belt north of the Grand Union Canal. Landscape/Visual The site is not overlooked by sensitive receptors. Tall structures		N.B. There is no planning condition that limits the number of	
Nominal potential throughput (tpa) (based on 65,000 per hectare)	Current Waste Inputs	Input tonnage 25,280 tpa counted in existing capacity.	
throughput (tpa) (based on 65,000 per hectare) Environmental Considerations Access/Highway Vehicular access to the site is from three priority junctions that connect onto Rigby Lane at the site's north-eastern and north-western boundaries. The north-eastern boundary of the site is currently designed to accommodate vehicular traffic movements associated with the WTS whilst the north-western access combines public access to the consented (as yet unbuilt) CA alongside HGV ingress for permitted CA collections. Egress by HGVs collecting from the CA occurs from the WTS access. Archaeology/Historic Interest CCHP Potential There are industrial areas adjacent to the site. Ecology/HRA The site is greater than 1km from any internationally/nationally designated site. Flood Risk/Water Protection There are no open water bodies in proximity to the site. Grand Union Canal across the road & Stockley Road Lake is to south west. Green Belt The site is near (55m) to Green Belt north of the Grand Union Canal. Landscape/Visual The site is not overlooked by sensitive receptors. Tall structures		Existing planning condition limiting daily inputs to 1,030 tonnes.	
Access/Highway Vehicular access to the site is from three priority junctions that connect onto Rigby Lane at the site's north-eastern and north-western boundaries. The north-eastern boundary of the site is currently designed to accommodate vehicular traffic movements associated with the WTS whilst the north-western access combines public access to the consented (as yet unbuilt) CA alongside HGV ingress for permitted CA collections. Egress by HGVs collecting from the CA occurs from the WTS access. Archaeology/Historic Interest CCHP Potential There are industrial areas adjacent to the site. Ecology/HRA The site is greater than 1km from any internationally/nationally designated site. Flood Risk/Water Protection There are no open water bodies in proximity to the site. Grand Union Canal across the road & Stockley Road Lake is to south west. Green Belt The site is near (55m) to Green Belt north of the Grand Union Canal. Landscape/Visual The site is not overlooked by sensitive receptors. Tall structures	throughput (tpa) (based	33,870 tpa (after deduction of existing capacity contribution).	
connect onto Rigby Lane at the site's north-eastern and north-western boundaries. The north-eastern boundary of the site is currently designed to accommodate vehicular traffic movements associated with the WTS whilst the north-western access combines public access to the consented (as yet unbuilt) CA alongside HGV ingress for permitted CA collections. Egress by HGVs collecting from the CA occurs from the WTS access. Archaeology/Historic Interest CCHP Potential There are industrial areas adjacent to the site. Ecology/HRA The site is greater than 1km from any internationally/nationally designated site. Flood Risk/Water Protection There are no open water bodies in proximity to the site. Grand Union Canal across the road & Stockley Road Lake is to south west. Green Belt The site is near (55m) to Green Belt north of the Grand Union Canal. Landscape/Visual The site is not overlooked by sensitive receptors. Tall structures	Environmental Considerat	tions	
Interest CCHP Potential There are industrial areas adjacent to the site. Ecology/HRA The site is greater than 1km from any internationally/nationally designated site. Flood Risk/Water Protection There are no open water bodies in proximity to the site. Grand Union Canal across the road & Stockley Road Lake is to south west. Green Belt The site is near (55m) to Green Belt north of the Grand Union Canal. Landscape/Visual The site is not overlooked by sensitive receptors. Tall structures	Access/Highway	connect onto Rigby Lane at the site's north-eastern and north-western boundaries. The north-eastern boundary of the site is currently designed to accommodate vehicular traffic movements associated with the WTS whilst the north-western access combines public access to the consented (as yet unbuilt) CA alongside HGV ingress for permitted CA collections. Egress by HGVs collecting	
Ecology/HRA The site is greater than 1km from any internationally/nationally designated site. Flood Risk/Water Protection There are no open water bodies in proximity to the site. Grand Union Canal across the road & Stockley Road Lake is to south west. Green Belt The site is near (55m) to Green Belt north of the Grand Union Canal. Landscape/Visual The site is not overlooked by sensitive receptors. Tall structures	o,	Lies in vicinity of significant Palaeolithic finds.	
designated site. Flood Risk/Water Protection There are no open water bodies in proximity to the site. Grand Union Canal across the road & Stockley Road Lake is to south west. Green Belt The site is near (55m) to Green Belt north of the Grand Union Canal. Landscape/Visual The site is not overlooked by sensitive receptors. Tall structures	CCHP Potential	There are industrial areas adjacent to the site.	
Protection Union Canal across the road & Stockley Road Lake is to south west. Green Belt The site is near (55m) to Green Belt north of the Grand Union Canal. Landscape/Visual The site is not overlooked by sensitive receptors. Tall structures	Ecology/HRA		
Canal. Landscape/Visual The site is not overlooked by sensitive receptors. Tall structures		Union Canal across the road & Stockley Road Lake is to south	
	Green Belt	` '	
		•	

Public Rights of Way	The pedestrian pavement of Rigby Lane runs alongside the road adjacent to the main access road.
Key Development Criteria	
Archaeology	Proposals should be supported by a desk-based assessment unless agreed with English Heritage
Landscape/Visual Impact	The site falls within a height restriction zone with limits applied.

Site Name	Twickenham De	pot	
Site Ref. No.	342		
Locational Information			
Borough	Richmond Upon Thames	Site Area (hectares)	2.67
Easting	TQ 15163	Northing	73590
Site Address	Twickenham Central Depot, Langhorn Drive, Twickenham Middlesex, TW2 7SG		
Site Location	To the north is the Harlequins Rugby ground (The Stoop). The land immediately abutting the northern edge of the Depot is an open tarmacked area (used for a hospitality marquee by Harlequins Rugby stadium on match days). To the North East is a 4 storey residential block fronting Langhorn Drive. To the east is public open space including a children's playground. To the south is a railway line and across the railway line is open space. To the west is the Duke of Northumberland's River (a branch of the River Crane) beyond which is a residential area (Conservation Area).		
Neighbouring Uses (within 250 metres)	The site is immediately adjacent to the Harlequins Rugby ground and stadium. A block of 4 storey residential apartments is located along Langhorn Drive to the north, and Richmond upon Thames College lies to the north east. A playing field with children's playground is located to the east. Allotments are just to the south of the railway line. To the west of the site, a residential area of detached houses is located on the opposite bank of the Duke of Northumberland's River (branch of the River Crane).		

Planning Status	The Depot site has been, amongst other things, used for the following purposes for in excess of 10 years: • Facilities for the parking of refuse and recycling vehicles • Material Recovery Facility and bulking facilities to support municipal recycling services.	
Allocation in Borough Local Plan	The site is identified as a Proposals site in the London Borough of Richmond Site Allocations Plan for Council Depot facilities and continued waste management (TW 9). "To improve and rationalise the Council's existing depot facilities, and repositioning, intensification and improvement of the waste and recycling facilities." The adjacent Harlequins Site (TW8) and the Richmond upon Thames College site (TW10) are also identified.	
Current Use	Civic Depot hosting contractors for LB Richmond and some DSO staff and services, including a number of waste related operations. Waste related use includes bulking of: source separated and partially commingled kerbside collected recyclables, arboriculture wood/ green wastes, street cleansing waste and construction and demolition waste from pavement repairs. There are many buildings on site including prefabricated offices, a Victorian brick building, bulking bays, workshops and covered vehicle storage. There is a two storey detached house (owned by LB Richmond and occupied by former employees) located immediately adjacent to the boundary at the south of the site.	
Current Vehicle Movements	The site is currently accessed by employee's private vehicles and light vans and HGVs of various sizes.	
Current Waste Inputs	This site was recently permitted (May 2013) but contractors operate under exemptions. Input tonnage not counted in existing capacity.	
Nominal potential throughput (tpa) (based on 65,000 per hectare)	173,550 tpa.	
Environmental Conside	rations	
Access/Highway	Primary access to the site is from the A316 along Langhorn Drive which is also used for access to Harlequins Rugby Club, Richmond College and residential properties. Access may also be gained from Craneford Way through a controlled gate.	

CCHP Potential	The Site Allocations Plan identifies the Harlequins Site and the Richmond upon Thames College site as proposals sites which will have significant power requirements. A part of the site may be used for ancillary educational facilities or limited residential development and this might provide a heat load opportunity.		
Archaeology/Historic Interest	There is a disused Victorian pump house in the middle of the site. This building is designated as a Building of Townscape Merit which would need to be retained, potentially constraining development. Lies within the Crane Valley Archaeological Priority Area.		
Ecology/HRA	The site is greater than 1km from any internationally/nationally designated site. However parts of the Crane Valley are identified as a Local Site of Nature Conservation Importance.		
Flood Risk/Water Protection	The site is not located within a Flood Zone. But as the site is greater than 1ha, a flood risk assessment that focuses on the management of surface water run-off will be required for any re-development.		
Green Belt/MOL	The site is not in or near Green Belt. There is MOL (Metropolitan Open Land) to the south and east of the site and along the Duke of Northumberland's River to the west.		
Landscape/Visual Impact	Existing buildings on the site range between 2 and 6 metres high. Apart from a small raised area in the middle of the site, the site is level with the surrounding area. There is a mixture of buildings, fencing and trees which offer partial or full screening of the site from all directions.		
	Views of the site from the north would be from the Harlequins Rugby stadium, and a new 4 storey block of residential apartments on Langhorn Drive, and across open ground from Richmond College.		
	Views of the site from the east can be gained across the open space and the access from Craneford Way. This may be obscured if the additional land on the eastern portion of the site were to be developed.		
	Views of the site from the south would be screened by trees on the boundary and the undeveloped land south of the railway line designated as Public Open Space.		
	Views of the site from the west would be partially screened by the vegetation and trees along the site boundary adjacent to the river.		

Public Rights of Way (PRoW)	There are no PRoW crossing the site.	
	The site is bounded by public footpaths including the River Crane path that provides pedestrian access to the Harlequins Stadium.	
Key Development Crite	ria	
Archaeology	Proposals should be supported by a desk-based assessment unless agreed with English Heritage	
Flood Risk/Water Protection	Redevelopment of this site is likely to require a Stage 2 Flood Risk Assessment. National Planning Practice Guidance advises that waste treatment is compatible with Floodzone 3a. Although the site is not within a Flood Zone, a flood risk assessment that focuses on the management of surface water run-off will be required. The Environment Agency has advised that a setback of a minimum of 8 metres from the top of the bank of the River Crane - a tributary of the River Thames - should be incorporated into any re-development proposals. Prior written consent will be required from the Environment Agency for any works within 8 metres of the River Crane and the Duke of Northumberland's River; this is irrespective of planning permission.	
Access/Highway	Redevelopment of the site would need to pay particular attention to the site access along Langhorn Drive which is shared with the occupiers of residential dwellings and visitors to the rugby stadium (especially on match days). The emerging LB Richmond Site Allocations Plan recognises that any intensification of uses is likely to require the provision of a signalised junction between Langhorn Drive and the A316, subject to TfL approval. Vehicular access from Craneford Way should be kept to a minimum.	
Archaeology/Historic Interest	Any new scheme would be required to retain the Victorian pump house; result in improvement and extension of the public open space adjoining the Duke of Northumberland River and the backdrop to the Craneford Way playing fields; and preserve or enhance the character or appearance of the Rosecroft Conservation Area.	

Site Name	Western International Market		
Site Ref. No.	2861		
Locational Information			
Borough	Hounslow	Site Area (hectares)	3.2
Easting	TQ 5109	Northing	1785
Site Address	Western International	Market, Southall, UB2	5XH
Site Location	Site is located in an industrial area to the northeast of Junction 3 of the M4 motorway. The site is located to the south of Hayes Road and to the west of Southall Lane. To the north of Hayes Road is Bulls Bridge Industrial Estate.		
Neighbouring Uses (within 250 metres)	There is a raised soil embankment on the southern site boundary and no buildings currently overlooking the site. The land to the west has been developed in association with the redevelopment of Western International Market which sells food and horticultural produce, open land to south, and industrial/retail areas to the east and north with the most proximal uses being Costco and a data centre. The M4 is audible from the site.		
Planning Status	In March 2006, planning permission was granted subject to a legal agreement which provided for the demolition of buildings on the site and development of a wholesale horticultural market with offices, food wholesale facilities, loading bays, storage areas, associated buildings, ancillary facilities and surface car parking to the west of the site. This included the provision of a public weekend market and development of an employment building (B1, B2, and B8 uses) with associated car parking, loading and access (Ref No: 01032/E/25).		
Allocation in Borough Local Plan	No		

Current Use	The large site comprises land which is level and undeveloped. The international market has been demolished, so the site is clear of any buildings or other structures.	
Current Vehicle Movements	None	
Current Waste Inputs	None	
Nominal potential throughput (tpa) (based on 65,000 per hectare)	208,000 tpa	
Environmental Conside	erations	
Access/Highway	The site has very good access to strategic roads A312 and M4 via Hayes Road which is primary road.	
Archaeology/Historic Interest	Major prehistoric/Saxon site excavated to northwest. The Brentford Fountain Western International Market - a Grade II Listed Monument is adjacent to the site.	
CCHP Potential	There are industrial areas adjacent to the site.	
Ecology/HRA	The site is greater than 1km from any internationally/nationally designated site.	
Flood Risk/Water Protection	There are no open water bodies in proximity to the site.	
Green Belt	The Site is adjacent to Green Belt	
Landscape/Visual Impact	The site is in an industrial/retail setting and so there are few sensitive receptors. There is at least one gas holder in the vicinity of the site that forms a prominent landmark and draws the eye when viewing the site from the south.	
Public Rights of Way	There are no PRoW crossing or immediately adjacent to the site.	
Key Development Crite	eria	
Archaeology	Applications involving groundworks should be supported by desk- based assessment, and likely to require evaluation trenching.	

West London Waste Plan Adopted Plan

Flood Risk/Water Protection	The site is greater than 1ha and so a flood risk assessment that focuses on the management of surface water run-off will be required.
Visual amenity	Some screening of the site would be required depending on the nature and scale of any development. Particular attention would need to be paid to building siting, materials, height, design and landscaping so as to be sympathetic to the adjacent Green Belt.
Neighbouring Land Uses	Proposals should carefully consider existing and proposed neighbouring land uses and ensure that any development will not result in any significant adverse impact on these uses. In particular, such impacts, including those on air quality, will include those which might arise from the construction and operation of the site and the movement of vehicles associated with any proposal.

Appendix 7 - Relationship between WLWP policies and previously adopted policies in Boroughs' DPDs

The following tables show how the policies of the West London Waste Plan have superseded previously adopted polices contained in the six constituent Boroughs' Development Plan Documents.

London Borough of Brent

Superseded Policy in Core Strategy (Adopted 2010)		Replacement West London Waste Plan Policy	
Policy No.	Policy Title	Policy No.	Policy Title
N/A	N/A	N/A	N/A

Brent Unitary Development Plan (UDP), 2004 (Planning Policy Relevant in Brent, June 2011) ⁴⁵		Replacement West London Waste Plan Policy	
Policy No.	Policy Title	Policy No.	Policy Title
W3	New Waste Management/ Manufacturing Proposals – Environmental and Access Criteria	WLWP 4	Ensuring High Quality Development
W4	Waste Management / Manufacturing Areas	WLWP 3	Location of Waste Development
W5	Safeguarding of Waste Facilities	WLWP 2	Safeguarding and Protection of Existing and Allocated Waste Sites
W6	Proposals for Waste Management Facilities outside Waste Management/Manufacturing	WLWP 3	Location of Waste Development

⁴⁵ Some of the policies in the Brent UDP (adopted in 2004) still make up part of the development plan for Brent. A Development Management Development Plan Document (DPD) will replace the remaining saved UDP policies once adopted. Consultation took place from 20 June to 31 July 2014. Development will need to be in accordance with the relevant development management policies of the UDP policies and in due course the Development Management DPD

	Areas		
W11	Waste Transfer	WLWP 4	Ensuring High Quality
	Facilities/Waste to Landfill		Development

Superseded Policy in Site Specific Allocations DPD July 2011		Replacement West London Waste Plan Policy	
Policy No.	Policy Title	Policy No.	Policy Title
N/A	N/A	N/A	N/A

London Borough of Ealing

Superseded Policy in Local Plan Core Strategy (Adopted April 2012)		Replacement West London Waste Plan Policy	
Policy No.	Policy Title	Policy No.	Policy Title
1.2 (i)	Delivery of the Vision for Ealing 2026 (clause (i))	WLWP 2	Safeguarding and Protection of Existing and Allocated Waste Sites
		WLWP 3	Location of Waste Development
		WLWP 4	Ensuring High Quality Development
		WLWP 5	Decentralised Energy
		WLWP 6	Sustainable Site Waste Management
		WLWP 7	National Planning Policy Framework: Presumption in Favour of Sustainable Development

London Borough of Harrow

The table below lists the relevant waste policies of the Harrow Unitary Development Plan (2004) that were deleted by the Secretary of State on 28th September 2007 and those deleted upon the adoption of the Harrow Development Management Policies DPD on 4th July 2013.

Policy No.	Title	Date of Deletion
SEP3	Waste General Principles	28 th September 2007
EP16	Waste Management, Disposal and Recycling	4 th July 2013
EP17	Waste Generating Activities	28 th September 2007
EP18	Landfilling	28 th September 2007
EP19	Aggregates	28 th September 2007
D8	Storage of Waste, Recyclable and Reusable Materials in New Development	28 th September 2007

Superseded Policy in the Harrow Core Strategy (Adopted 16th February 2012)		Replacement West London Waste Plan Policy	
Policy No.	Policy Title	Policy No.	Policy Title
N/A N/A		N/A	N/A

Superseded Policy in the Harrow Development Management Policies DPD (Adopted 4 th July)		Replacement West London Waste Plan Policy	
Policy No.	Policy Title	Policy No. Policy Title	
N/A	N/A	N/A N/A	
Superseded Policy in the Harrow & Wealdstone Area Action Plan DPD		Replaceme	nt West London Waste Plan

(Adopted 4 th July)		Policy	
Policy No.	Policy Title	Policy No.	Policy Title
N/A	N/A	N/A	N/A

Superseded Policy in the Harrow Site Allocations DPD (Adopted 4 th July)		Replacement West London Waste Plan Policy	
Policy No.	Policy Title	Policy No.	Policy Title
N/A	N/A	N/A	N/A

London Borough of Hillingdon

Superseded Policy in Local Plan Strategic Policies (Adopted November 2012)		Replacement West London Waste Plan Policy	
Policy No.	Policy Title	Policy No.	Policy Title
EM11	Sustainable Waste Management	WLWP 2	Safeguarding and Protection of Existing and Allocated Waste Sites
		WLWP 3	Location of Waste Development
		WLWP 4	Ensuring High Quality Development
		WLWP 5	Decentralised Energy
		WLWP 6	Sustainable Site Waste Management
		WLWP 7	National Planning Policy Framework: Presumption in Favour of Sustainable Development

London Borough of Hounslow

Superseded Policy in Unitary Development Plan (December 2003)		Replacement West London Waste Plan Policy	
Policy No.	Policy Title	Policy No.	Policy Title
ENV-P.2.2	Landfill	WLWP 3	Location of Waste Development
ENV-P.2.1	Waste management	WLWP 6	Sustainable Site Waste Management
ENV-P.2.3	Waste management facilities	WLWP 2	Safeguarding and Protection of Existing and Allocated Waste Sites

London Borough of Richmond

Saved Policy in the Unitary Development Plan (Adopted 2005)		Replacement West London Waste Plan Policy	
Policy No.	Policy Title	Policy No.	Policy Title
CCE22	Waste Collection and Disposal	WLWP 2	Safeguarding and Protection of Existing and Allocated Waste Sites
		WLWP 3	Location of Waste development
		WLWP 4	Ensuring High Quality Development
		WLWP 5	Decentralised Energy
		WLWP 6	Sustainable Site Waste Management
		WLWP 7	National Planning Policy Framework: Presumption in Favour of Sustainable Development

West London Waste Plan Adopted Plan

Core Strategy (Adopted 2009)		Replacement West London Waste Plan Policy	
Policy No.	Policy Title	Policy No.	Policy Title
CP6	CP6 Waste	WLWP 2	Safeguarding and Protection of Existing and Allocated Waste Sites
		WLWP 3	Location of Waste development
		WLWP 4	Ensuring High Quality Development
		WLWP 5	Decentralised Energy
	WLWP 6	Sustainable Site Waste Management	
		WLWP 7	National Planning Policy Framework: Presumption in Favour of Sustainable Development